



Cambridge O Level Pakistan Studies

2059

Paper 1 and Paper 2

For examination from 2015





# **Contents**

ntroduction	2
Assessment at a glance	3
Paper 1 – The history and culture of Pakistan	
Paper 2 –The environment of Pakistan	59

### Introduction

The main aim of this booklet is to exemplify standards for those teaching Cambridge O Level Pakistan Studies (2059), and to show how different levels of candidates' performance (high, middle and low) relate to the subject's curriculum and assessment objectives.

In this booklet candidate responses have been chosen to exemplify a range of answers. Each response is accompanied by a brief commentary explaining the strengths and weaknesses of the answers.

The questions, mark schemes and pre-release material used here are available to download as a zip file from Teacher Support as the Example Candidate Responses Files. These files are:

Question Paper 1, June 2015			
Question paper	2059_s15_qp_1.pdf		
Insert	2059_s15_in_1.pdf		
Mark scheme	2059_s15_ms_1.pdf		
Question Paper 2, June 2015			
Question paper	2059_s15_qp_2.pfr		
Insert	2059_s15_in_2.pdf		
Mark scheme	2059_s15_ms_2.pdf		

For each question there are examples of marked candidate responses each with an examiner comment on performance. Comments are given to indicate where and why marks were awarded and how additional marks could have been obtained. In this way, it is possible to understand what candidates have done to gain their marks and what they still have to do to improve.

This document illustrates the standard of candidate work for those parts of the assessment which help teachers assess what is required to achieve marks beyond what should be clear from the mark scheme. Some question types where the answer is clear from the mark scheme, such as short answers and multiple choice, have therefore been omitted.

Other past papers, Examiner Reports and other teacher support materials are available on Teacher Support at https://teachers.cie.org.uk

# Assessment at a glance

For Cambridge O Level Pakistan Studies candidates take two compulsory components, Paper 1 and Paper 2.

Components	Weighting
Paper 1 The history and culture of Pakistan	1 hour 30 minutes 50%
Section A (25 marks) – candidates answer <b>one</b> comp four parts: (a), (b), (c), and (d), which are linked by a c (b) are source-based questions using historical source graphic. Candidates use and interpret each source in Section B (50 marks) – candidates answer <b>two</b> questions	common theme. Parts (a) and es, either text or pictures/ answering the questions.
Each question has three parts:	
one part testing knowledge (4 marks)	
A factual answer of no more than one short paragraphs	graph is required.
<ul> <li>one part testing knowledge and understanding in appropriate information (7 marks)</li> </ul>	
Answers require at least two paragraphs of writing	ng.
<ul> <li>one part testing knowledge, understanding and a (14 marks)</li> </ul>	inalytical and evaluative ability
This includes the ability to synthesise information selected relevant examples and the ability to conquestion should be answered in an essay, in contwo pages of writing, not in note form.	npare and contrast. This
Total 75 marks. Externally assessed.	
and:	
Paper 2 The environment of Pakistan	1 hour 30 minutes 50%
Candidates answer <b>three</b> questions (25 marks each)	from a choice of <b>five</b> .
Each question:	
<ul> <li>consists of four separate parts: (a), (b), (c) and (d) one or more sub-parts</li> </ul>	; each part may be divided into
requires the ability to interpret and analyse resource.  may be diagrams, graphs, mans, photographs, talling the diagrams.	ables and written material. Part
<ul> <li>(d) of each question specifically assesses analysi</li> <li>requires the evaluation of information.</li> </ul>	5 SNIIG.

Teachers are reminded that the latest syllabus is available on our public website at www.cie.org.uk and Teacher Support at https://teachers.cie.org.uk

# Paper 1 – The history and culture of Pakistan

It is suggested that the following is read in conjunction with the Examiner Report which is written following each examination series.

### **Section A**

Section A requires candidates to consider the following sources.

### SOURCE A

Nawab Siraj-ud-Duala opposed the growing British power in Bengal in 1757. Robert Clive, commander of the British East India Company's troops that had just retaken Calcutta from the Nawab, began to re-establish control of Bengal. Clive was heavily outnumbered by the Nawab's forces, but persuaded Mir Jafar, the Nawab's commander, to switch sides and not fight when the two armies met. The Nawab opened the battle with heavy gunfire which went on until it started to rain heavily. Clive's troops covered their cannon and muskets to protect them from the rain, whilst the Nawab's troops did not. When the rain cleared, Clive attacked. The Nawab's troops retreated. 22 of Clive's soldiers were killed and 500 of the Nawab's soldiers were killed.

From Seven Years' War: Battle of Plassey by Kennedy Hickman

#### SOURCE B

### The British East India Company



A painting of a British official of the British East India Company riding in an Indian procession in 1825.

# Question 1

### This question is about the British in India

- 1 Study the sources (Insert) carefully and then answer the questions which follow.
  - (a) According to Source A, what reasons are suggested for the British victory at the battle of Plassey in 1757? [3]
  - (b) What does Source B tell us about the British East India Company in 1825? [5]
  - (c) Why were the British able to take control of India by 1850? [7]
  - (d) Was the work of the Christian missionaries the most important reason why the Indians opposed British attempts to westernise them between 1750 and 1850? Explain your answer.

    [10]

# Example candidate response – high

Question	Part	
		·
	٠ ،	Section A.
01	a)	Mix Jafar the Nawabs commander
		betraved the namph & switched sides
		and so made it easy for british to defeal.
		Naurobis forces. It started to rain heavily,
		and so clives hoops covered their conductive
		y muskets to protect them from the rain.
		whilst the nawabs troops abduot and so
		when rain cleaned, clive attacked
		The nawabs troops refreated, 22 soldiers
		of cline were littled however, 500
		soldiers of naviab were killed which shows
		that they were out numbered andso
		defeated.
@1.	(6)	. According to source B, it can be said
		that the company made alof of
		money & meniber were rich and respected
		in the picture, the p member of the company is riding a horse and wearing good clother, compared to the other
		company is riding a horse and wearing
		good dother, compared to the other
		people.
		Also the picture shows that the company
		was thought to be superior than the
		locals, as in the picture the official
		of the company has been painted
		brogger, and bodder than the other apparently
		was thought to be superior than the locals, as in the picture the official of the company has been painted brogger, and bodder than the other apparently small and inferna tooking indiairs.
1		

_	<del></del>	T
		The officials of the company were civilized.
		and well nowwered, as according to
		what source B shows the companys
		official is wearing more civil sed and
		official is vearing proper civil zed and
·····		, , , , , , , , , , , , , , , , , , , ,
01.		- The british had experience of Industrial
4.		The british had experienced industrial sevolution, due to which they had
		advanced weapoury and modern technique
		which gave them an edge over the
		indiane who used old and outdated
		- The british had gotten alot of sevenue
		Comment was gotten and beginning
		from was like plassey and busas,
		and favourable trading with the Nawabii
	<u>'</u>	hence they used those revenues, to
		canaging strong changthan their military,
		- The british foreght with devotion under
		Queen, and strong military leaders
		and who made cliver stratedgies that
		could not be challenged by the weak
		undranaruy.

# Example candidate response – high, continued

(ds	. christeau missionaries came to India
	to setup schools in which they taught
	christianity, and expected the totals
	to give up their religion and conveil
	to chrictianity, this was seen as
	a religious threat by the highaus.
	andso they resented.
	British banned the religious custom
.,	suffee of hindus in which the widow
	had to burn herself alives with the dead
	body of her husband, this was seen
	as sergious interference by the thirdu
	and so rescuted.
	the british who duced co-education
	system however, som Indians took
	this as cultural interference of british,
	without due respect to the soligion
	teretings of the hidrans, specially
	muslims, as they observed pardah
	for woman, that couldn't be observed
	in co-education and so reserved.
	britisk utroduced radway sytem,
	although this was an efficient mean
	of transport still the indians were
	aumorged as they thought the british
	were uterfering in their day to day hives
	British had experienced hidustrial
	revolution due to which, they had
	Dasso machinerys to produce large
	was amount of keloth, which was
	then sold at cheaper prices

this angered the hidian weavers
as they became jobless due to comperatuel
expensive cloth of co reserved.
British replaced personavarion english with
persian as official lamorage that
was another cause of resent morel
as ludious became uneducated
and so tobless.

### Paper 1 – The history and culture of Pakistan

### Examiner comment - high

(1a) The candidate was able to correctly identify three reasons from Source A for the British victory at Plassey in 1757.

### Mark awarded = 3 out of 3

(1b) The candidate makes two inferences about the British East India Company supported by details taken from Source B. The candidate's answer is appropriate and they have made good use of the source. This answer is awarded maximum marks in Level 3.

#### Mark awarded = 5 out of 5

(1c) The candidate has given and explained three reasons why the British were able to take control of India by 1850. All three explanations are accurate, concise and relevant. As a result, the candidate has produced a well-explained answer which meets the requirements of Level 3.

#### Mark awarded = 7 out of 7

(1d) The candidate wrote an articulate response to the question. A top Level 4 answer was achieved as the candidate was able to explain the effects of the work of the Christian missionaries as well as identify why other factors caused opposition. The candidate understood that the candidate was able to recognise the question required reasons for opposition to 'westernisation' rather than any other general opposition to the British. The end date was 1850 and it was pleasing that the candidate didn't go beyond this date, since such work would have been irrelevant to the question.

Mark awarded = 9 out of 10

Total marks awarded = 24 out of 25

# Example candidate response – middle

Question	Part	
		Section A
1	<u>a)</u>	Battle of Plassey was won by the British.
<u> </u>	· .	One of the main reason's was Nawah's
		Brown commander's treachery. He was
		convinced by the Robert Clive's persuasion.
·		the Strategy that Robert & Clive
		used was another reason. He covered his
		troops from the heavy rain. They also had
		superior weapons which benifited them.
1	<u>b)</u>	Source B tells us that British East India
		company had slowly and strategically
		gained political ossi and military power
		in the sub-continent. It can be seen
		that the British official was at the front
		top, followed by his loyal Indians.
		The FIC's army can also be seen in
		the source. By 1825, they had gained
	:	enough strength and power to be a force to
		be reckaned with.
		The locals can also be seen in the
		procession, which shows they had accepted
		the British superiority. do
		J

1	<u>~ )</u>	East India Company started trading in
	<u>c)</u>	the Sub-continent in 1612. They set up
		their Randagarries in Madras, Culcutta and
		Bombay. Their trade with India proved so
		successful that they wanted to protect and
		ensure its survival and profitability.
		They set up their own as army
		to protect their bases. The French wanted
		part in the trade, so they encouraged
	_	Nawab of Bengal to attack one of the
		basis. Through Robert Clive's effective planning.
		he beat Nawab Siraj-ud-Daula in the
		battle of Plassey. This elevated EIC's power
		in the eyes of the Indians.
		Next open Battle was the Battle
		of Burar in which EIC & came out victoriou
		and got a hold of Bihar and Orissa.
		EIC wanted to secure their spice
		trade by acquiring the South of sub-continent.
		They beat Marathas who were rising and
		got a the hold of Deccan too.
		They are grown the first the battle
		COUR DUCK FLOO
		Prices of Mysore beat them twice.
		However, they were able to beat Tipu Pullan
<u>-</u>		twice and get the hold of Mysore
		However, they were able to beat Tipu sultan twice and get the hold of Mysore too. After this they annexed single too.
	-	indians could do little to stop
		this due to British supremacy in the
		their artillery. But EIC was backed by
		they artillery. Books til was backed by

		the world's greatest power, Brees Britain. They
		had a constant supply of arms and finds. They also had an effective communication
		They also had an effective communication
		Syctom.
		This is why British were able to take
		control of India by 1850.
		, ,
1	<u>d)</u>	Indians opposed British attempts to westernize
		them and Christian musionaries who were
		backed by the British was one of the
		reasons.
		EIC also brought Christian missionaries
		as with them who started preaching
		Christianity in the sub-continent. They
		believed in the supremacy of their
		religion and wanted to spread that
		acoross the sub-continent. This was
		opposed by the thindus and Muslims, both,
		alike. Forceful conversions to christianity also took place
		However, there were other reasons
		too. British brought with them, their western
		education. They changed the official
		language to English, which was previously Urdu. They believed in ethnocentrism. As one British official said "One shelf of good English leterature is worth the whole of
		order British afficial said " One shall and
		tracks leave track in the shelf of good
		subconfinent and Avab ". The whole of
		They also changed the modium
		They also changed the medium of education to English. They started wo-educate this was opposed by the Muslims
		This was apported by the Mullims
		The reasons

Paper 1 – The history and culture of Pakistan

<del></del>	<u> </u>
	because they believed this was Un-Islamic.
	When the British banned Suttee, the act
	of burning a widow alive along with
	her dead husband, the thindus verolted
	as well as this was a thindu custom.
	Therefore, eventhough the work
	of Christian missionaries was greatly
	opposed by Indians as they believed this
	would westernize them; the implementation
	of English language as the official language and the medium of education
	language and the medium of education
in Engli	were relatively more important reasons
J	of opposition.
	0 11

### Examiner comment - middle

(1a) The candidate identified two correct reasons from Source A for the British victory at Plassey in 1757. Two additional reasons were given, one of which was an inaccurate representation of the source and the other of which used the candidate's own knowledge, which wasn't asked for in the question.

#### Mark awarded = 2 out of 3

(1b) The candidate makes two inferences about the British East India Company, but these were unsupported by any detail from Source B. As a result, the answer was awarded a mark in Level 2. In order to reach Level 3, candidates should support their inferences using details from relevant sources.

#### Mark awarded = 3 out of 5

(1c) The candidate wrote a long answer in response to the question on the ways in which the British were able to take control of India by 1850. Parts of the answer were irrelevant to the question, as they referred to the East India Company or described various battles that the British were involved with on the subcontinent. In the last few lines, the candidate was able to provide a reason and an explanation, thereby gaining a mark at the bottom of Level 3.

#### Mark awarded = 5 out of 7

(1d) The candidate was awarded a Level 3 mark as much of their answer to this question was descriptive. They identified reasons for opposition but did not explain why these reasons led Indians to oppose British attempts as westernisation. The candidate was also able to explain the role of Christian missionaries. However, the other reasons that were advanced were explained and so a low Level 3 mark was awarded for this response.

Mark awarded = 5 out of 10

Total marks awarded = 15 out of 25

Paper 1 – The history and culture of Pakistan

# Example candidate response – low

Question	Part	
		: Section A.
QI	,	
	<u> (a.)</u>	In bengal 1257 hours siraj-ud-Dala
		opposed grasing british power in bengal.
		to EIC has vetelen the Calcutta from
		Wands. The battle was heaving gunfine
		which went unit it stated to rein
		heavily. 22 solider wast of Clive whe
		Killedand 500 og Nawabis solides were
		rilled.
	1	
	_b <u>_</u>	this photograph is about british East India
	<del></del>	Company and it tells many of the enperors
		are proteting the brains poursion leade
		And many of the slaves can be seen in back with no weaponery and they are
		Standing in Viopeet. The others hand are
		ocopi ocopical by the weaponey diel
		protection de hade and At they back.
		of cade wo have ken could be
		seen who are also perceting. Manyof This picture is describing that they all are guity respect to leade.
		This Dichre is describing Ast May 311
	•	are guty respect to leade.
		J . )
		·
	5	As . British sto saw that Indidus could be
		made his trading patroather, while
٠,	•	As British sto sque that Indidus could be made his tradity patroather while they hade agreement to Indians to be
	-	J

	their frading patner. As thirdus whe busy in battle the british saw an opporting and they slowly make East India Company
	were produced as Therefore Whelp ed them in taking over the Malia 1800.
<b>!</b> ! '	)
	The East India was the trading company Since in 1860 1752 they produced their manufactured goods by this Indians stock was decreasing and people prefer more to buy with goods.
	Botish At the who tritish gove greased estragies to the Army agrees in which there were muslim and trivalus. Hiralus

### Example candidate response – low, continued

	and huslim opposed by willy it because
	the extragics were coxted with pigand
	law fact. fet. As think can was sacted
	to hindus and pig fet was traam in
	2 1) in The colors of the street
	9slam. They reposed to use catragics.
	As in Many Schools christaility was being
	Boug tout to muslims and Indian Children
	which warried the both comment his
·	as they converning them their children
	to christainty. B. The As picked they picked
	their childrens from schools
	(**C(V C)Cd CD (**C)C)
	The group of Anya samaj which were
	forcefully daing convention of Mexims into
	forcefully dainy convention of Mestins into
	Humed when in rowell his monthin
	Theory in which he has stated that
	Hindi 20 and musling are his
	seperte nation.
	The Hirdi Dras conterverson As Indiana LOSAL were prosessoring ing the british to make Hirdi as national language as made to Ords. Therefore the two
	LOST were prove overwing the the british
	to make the ali is mational law are
	In a de la land a Thorne the than
	as the of the state of the stat
	nation them inticked
1	

### Examiner comment - low

(1a) The candidate correctly identified one reason from Source A for the British victory at Plassey in 1757. Other information from the source was given but this didn't relate to the reasons for the British victory.

### Mark awarded = 1 out of 3

(1b) Although the candidate gained maximum marks in Level 3 for this response. It was a difficult answer to mark since the candidate provided several unsupported references. However, enough relevant details were extracted from the source to place it in Level 3.

#### Mark awarded = 5 out of 5

(1c) The candidate's response to this question was limited. Some of the answer was irrelevant, but there was sufficient material to merit a Level 1 mark.

#### Mark awarded = 1 out of 7

(1d) The candidate's knowledge of the topic was limited and their answer contained some generalised statements and irrelevant information. The candidate identified one reason why Indians opposed British attempts to westernise them, which meant they were awarded a Level 2 mark. However, the candidate did not explain or evaluate this reason, which would have allowed them to access Level 3.

Mark awarded = 3 out of 10

Total marks awarded = 10 out of 25

# **Section B**

Candidates answer 2 questions from a choice of 4.

# Question 2

### Question 2

(a)	Who was Tipu Sultan?	[4]
(b)	Why was Urdu chosen as the national language in Pakistan in 1947?	[7]
(c)	Was the attempt to achieve a better understanding with the British the most import contribution that Sir Syed Ahmad Khan made to the Muslim cause during the nineted century? Explain your answer.	

# Example candidate response – high

<u>2</u>	a	Tipu Sultan was the leader of Mysone and a tough
		enemy for the British, he was also known as the Tiger of
		My sore, he departed the gritish many times and did
		not let them take control of the his land for quite
		some time, he was killed in 1499 by Governos Grenesal
		Wellesty and his lands were given to the British.
		7
2	b)	the Urdu was the banguage of Muslims in the
		Sub Continent, it was spoken by the Muslim
		population and was used in the courts of the
		Mawabs of Delhi. Infact ut was a rich min
		of Asabic, persion and Sanskrit, thus a langua
		-ge with such a sich history and background
		was bound to be chosen. Secondly many Urdu
		poets such as Amis Khusran had written
		in Usdu, Alsdu held immense cultural
		unipostance to Muslime and was "chiesen
		to be the language of the Muslim country
		Pakistan Jo Thirdly Jinnah was keen to
		promote Usdu and Sir Syed had also
		assometed it The squal his college inter the
		promoted at through his college infact the
		one of the reasons for formation of Muslim
		League was protection of Uselu, thus Usedu

# Example candidate response – high, continued

	,	
		acted as a unifying force for Judien Muslims and was therefore selected as their national language.
		and was therefore selected as their national
		lauguage.
_2	<u>(c)</u>	Sis Syed Ahmad Khan (SSAK) wrote a pamphlet
		called Loyal Mohammed ans of India in this pamphalit
		he brought to light the loyal services of Indian Muslim
		for British by doing so the British realized that Muslims
		were actually by all and so hostility towards them was
		neduced. Secondly he whote a pamphlet called Ahkaame
		Jaam e Able Kitaab' (food laws of people of the book)
		in this he highlighted the fact that Muslims and Christian
		were allowed by religion to oline together this encoura-
		- ged Muslims and British to will act with each other
		and remove their differences. Thirdly SSAK cleared
		a Brilish misconception, the Indians called British madarath
***********		the Bulish always mistook it as an unsulting term
		SSAK cleared this confusion and told the Brilish about
· · · · · · · · · · · · · · · · · · ·		This word meant helper thus this reflected the positive
		umage of Distrib for Judians and helped umprove
		welations. SSAR also founded the Grilish Judian Associ-
	·	-ation a plat form for British representatives to negotiate and cliques usues with Indian
		representatives, this helped to improve retation
		between the two.
		However SSAK made educational contribution
		too be bounded a scientific society at Chazipue
		which Is an lated works of Science from English
		Too, he founded a Scientific society at Chazipus which Is anilated works of Science from English Besieve and Asabic into Under, this helped to
		cincrease the scientific knowledge of Muslim
		Generally he also established the Mohammade Anglo Oriental School in 1875 which was
·		Anglo Oriental School in 1875 which was
		he untroduced the British Public School
		the untroduced the British Public School

		System in Judia making muslim students
		recieve better education leading to better
		job opportunities in future, secondly it also
		made the Muslims in a better position to
		communicate with British and was a unifying
		force for Muslim in absence of Muslim League.
		SSAR made many political contributions
		as well Congress had suggested open comp-
		etiture examinations, to for jobs in Civil Service
		and Government, however SSAR knew that the Hidus
		were more educated and would easily win all the
		posts so he rejected this reform and suggested a
		quota be kept in each sector for Muslims so that
		they wont be denied of equal opportunity. \$3
		the also gave the Two Mation theory at the Urdu/ Hindi
		controversy 1867, when Congress argued for Hindi
		as the official (arguage and Muslims stood for
		Urdu, this made him realize that thirdus and
		Muslime were two very different nations
		with two different demands and they a partition
		of some sort was required. Thus it can be seen that
		political reforms were more important as the Two Mation
桶	64	Theory paved way for formation of Palisten which
		is why SSAK is known as father of Pakistan
		Movement.
I	I	1.77

### Paper 1 – The history and culture of Pakistan

### Examiner comment - high

(2a) The candidate was able to recall at least four facts about Tipu Sultan and so gained maximum marks for this question. The answer was concise and accurate with little unnecessary detail. This was a very good answer.

### Mark awarded = 4 out of 4

(2b) The candidate had a clear understanding of this question and was awarded Level 3 marks because they gave three separate reasons which were well explained.

#### Mark awarded = 7 out of 7

(2c) The candidate began their accurate and well-argued response by describing the ways in which Sir Syed Ahmad Khan attempted to achieve a better understanding with the British. This part of the response was able to achieve the maximum mark within Level 3. The candidate then went on to discuss further contributions made to the Muslim cause by Sir Syed, which were well explained and evaluated. Overall the resulting mark achieved was the maximum within Level 4. This was an excellent answer, demonstrating authoritative knowledge and a clear understanding of the question.

Mark awarded = 13 out of 14

Total marks awarded = 24 out of 25

# Example candidate response – middle

Question	Part	
,		
2	رلى_	Urdu was chosen as the national
		language of Paleiston because of
		it great historical importance
		Dt had a rich literary Background
		and was a unitying force for the
		Muslim - Urdu played a very
		important role in the road towards
		independence. Urdu was considered
		to be the language of Muslims
		in India so Quaid -e- Asam
		said that Urdy was the language
		www.
		took alot of steps to promote it
		Under has atot of James There are
·		alot of Jamous with tern and scholars and poets such as Ghalib.
		and poets such as Chalib.
		Sir Syed Hhmed When also chose
		Ordu and took alot of steps in
		provoting the language It was
		Chosen as the national language
		because of its historical values
	·	and the benefits it brought to
		the Muslim ration.
,		•
,		
2	(a)	Tipu Sultan was a war hero
<u>.                                    </u>		the non-muslim rule, he was
		the non-muslim rule, he was
		successful in many battles and was a great warrior.
		was a great warrior.
<u></u>	L	

Paper 1 – The history and culture of Pakistan

2 (0)	Sir syed Ahmed was always believed
	that in order for Mulins to prosper
	and to cocceed, Muslims should
	co-operate with the British and
	get western education. After
	the war, the relations between
	British and Mustim workered The
	British believed that Muslim very
	solely responsible for the war
	and considered muslim as untrust-
	worthy Sir Sycd wonted to clear
	These misundes standing coming the
	British and worked hard to create
	a better understanding between the Mixim and the
	British He wrote many booles,
	One of his books was the causes
	of the Indian Revolt' in which
;	he explained that Muslims were
	not solely responsible for the war,
,	thindus also participated and there
	There saws bornes as to now
	the British policies provoked andian
	the British policies provoked Andran Some British were quite offended by the statements that Sir syed
	by the statements that sir syed
	made but others asked that they
	was some truth in what sir syed
	Ahned wrote the also wrote a
	Book called 'The loyal Mohammaders
	of India' for which he showed that the Muslim were quite
	loyal to the British.
	The Britishi

the also explained the meaning of
the word "Nadasath" which the Britis
The war was and water for britis
thought was as insult to them.
from Nasir which means helper so
from Nasir which means helper so
Muslims were vering this word
in a positive way the
After the war tindus started
adapting the British education and
quickly leaved english so
they were able to get jobs etc
(although they were only ninor posts
but the hindus were prospering
and the Muslim were refused
Gobs and as a result they were
becoming poor Sir Syrd Made the
becoming poot, Sir Syxd Made the muslims realize the importance of
potreet western education and cleare
the mis indestandings among the
Minding Heat Ociantial
Muslim that scientific education
does not lead them away from their religions beliefs but it bring
their religion, beliefs but it bring
you dover to God and it's creation
, 1 .1 V

### Paper 1 - The history and culture of Pakistan

### Examiner comment - middle

**(2a)** The candidate was able to recall two facts about Tipu Sultan and so gained two marks for this question. The answer was short but accurate, although the amount of knowledge shown was limited.

### Mark awarded = 2 out of 4

(2b) The candidate had a good understanding of this question and was able to explain three separate reasons, scoring maximum marks.

#### Mark awarded = 7 out of 7

(2c) The candidate understood the requirements of this question, and was able to explain the contribution made by Sir Syed Ahmad Khan to the Muslim cause during the nineteenth century. The candidate explained his attempts to achieve a better understanding with the British. A mark towards the top of Level 3 was achieved for this. The candidate then went on to mention only one other contribution of Sir Syed, which, though well explained, resulted in a low Level 4 mark.

Mark awarded = 10 out of 14

Total marks awarded = 19 out of 25

# Example candidate response – low

LI	
2 (04	Tipu saltan was a famous Indian heady
	who was well-known for his wealth power
	and Batthe Skills, He was one of the
	The First the Tudian heading to use
	European weaponry. He 15 dlso Rounous
	for defeating many invaders and the
	British once.
· 16)	Updn was chosen as the national language
	For mouse was sone but markly, because
	For many people were familiar with
	it Also, the main beauty such as Quarte-4.
	zam spokeit
	Another reason is that unduis easy to
	Learn as it is a mixture of many language
	Such as persoan, Agabre and English.
	urdu has also Chasen because it They
	used a local language such as pashtos
	Other people would want their language
	to be chosen as well.

# Example candidate response – low, continued

C	Sir Syed Ahmad khan contributed alot
	to the musting and travel his best to have
	peace fal relations. Hers very famous
	for Writing the book, "Tone Loyal Moham-
	madans of Indual and a particular
	"Izalat-ul-Akhfa"
	He fried his best to Registrate the
	Mus that the Brytish were
	Now their rulers alla file would have to
-	accept that. With the help of Maule are
	A fax bussain & Itali, healso bried to per
	Suesche the Mushing into cooperating with
-	the others give they were the ravers
	now and that cred ting problems with
	their own rabors would not be such a
	good ided.
	He also spour alot of his time trying
	to educate Muslims and to try to server
	afe the differences between Sunnis and
	Shias so he started the Juglio-orienta
	School which later on furne into quiniversity
	I'm letter our and Iticarh, This also was of the
	to any one and many students became successful rafty studying here.
	successful rafter studying here.
	But the most important wears and
	Villen bouton was partially the attempt to
	improve the relations between the british and muslims.
	and rusting.
,	

### Examiner comment - low

(2a) The candidate was able to recall three facts about Tipu Sultan and so gained three marks for this question. The answer was accurate and concise but the amount of specific knowledge shown was limited.

### Mark awarded = 3 out of 4

(2b) The candidate had some understanding of the question and was able to explain, though somewhat weakly, two separate reasons for the choice of Urdu. As a result the candidate scored a Level 3 mark.

#### Mark awarded = 6 out of 7

(2c) Unfortunately the candidate was only able to describe some of the work of Sir Syed rather than explaining or evaluating it, and as a result was only able to score a mark within Level 2. Candidates should include explanation and evaluation in order to attain marks higher than Level 2.

Mark awarded = 5 out of 14

Total marks awarded = 14 out of 25

# Question 3

### Question 3

(a)	What was the All India Khilafat Conference?	[4]
(b)	Why did Jinnah produce his 14 Points in 1929?	[7]
(c)	How successful were the three Round Table Conferences of 1930-1932? Explain your answ	ver. [14]

# Example candidate response – high

Question	Part	
∅3.	a).	The All India khilafat conference was
		held in order to support for the
	***************************************	Khilafat Movement by Muslim league
		and Congress. The tenders The Khilafat Movement was against the British
		attacking the Ottoman Empire and Muslim
		Caliphate. It also lead to the Non-Cooperato
		movement of State Gandhi against the
		war. on
Ø3·	h)	APC)
		After, the All Partyles conference in 1928 to ear scrutinize the Simon Commission,
		The Nehry Report was published due &
		which was a biased towards the Hindu
		and opposed by J. Muslim Leagge Therefore,
		Jinnah gave his 14 points in against the
		Nehru Report dema representing the political
		rightsof Musima
		Secundly, the Jinnaha gave his 14 points
	· · · · · · · · · · · · · · · · · · ·	because he demanded One Third seats
		for the muslim minority which was
	·	refused by the APC.
		Lastly, Jinnah knew that the British
		west going to announce how referms
		were going to announce how referms
		lay out the muslim domands and political
·		wither 'estern'
	, mis *4	· ·
!		

### Example candidate response – high, continued

		November.
		(Held in September 1930) 7
Q3.	_ري.	In the first Routh lable Conference (RTC)
		the congress was not present. As it was
		the Biggest party of India, the RIC could not be very successful Housever, in its
		not be very successful. However, in its
		absence mustime did get some benefits
		Congress was absent because it wanted
		assurance of that the discussed points
		Will be implemented by the British Whereas
		the British did not got promise any assurance
		Muslims were quaranteed provincial
		separate ellectorates and & Punjab and
		Sindh were to be seperate provinces.
•		And extra weightage was also goven
		honce mustims were a happy
		(Held in September 1931) ?
		\$ In the second RTC extalthough
		Gardhi use present, he refused the
		to recongise and protect intrests of
		minorities due to which it the 2nd RIC
		failed. Besides this the new Consorvative
		party in Britain was less inclined Dward
		granting concessions to Indians which
		is why the 2nd RTC failed as the
		organizers of the BTC werant enough intereste
		in it themselves Besides this, a deadlock
		was created as between languess and Muslim
		League over Jinnah's 14 points and the
		Nehra Report. Thus the RTC failed.
		The third RTC was had in November 1932.
		This was the most unsuccessful RTC of
		the three as firstly, Lord Sywin & was

		replaced by Lord Wavell, who was considered
	:	replaced by Lord Wavell, who was considered less likely to give the Indians concessions
-	,	Secondry, the the major leaders of Congress were Jailed (Nehru and Grandhi) due to Non-Coop movement.
		Congress were Jailed (Nehru and Grandhi)
		And Jinnah was in involuntary exile
		due to which the third RTC failed.
		without any Success.

### Paper 1 – The history and culture of Pakistan

### Examiner comment - high

(3a) The candidate was able to recall four facts about the All India Khilafat Conference and so gained a maximum four marks for this question.

### Mark awarded = 4 out of 4

(3b) The candidate understood the demands of the question and was able to write a short but accurate answer. They included two reasons and explained their answer well, gaining a mark at the top of Level 3.

#### Mark awarded = 6 out of 7

(3c) The candidate realised the importance of focusing on the words 'how successful' in the question and proceeded to explain the successes and failures of each Round Table Conference. As a result they scored a mark within Level 4.

Mark awarded = 11 out of 14

Total marks awarded = 21 out of 25

## Example candidate response – middle

Question	Part	
2	(a)	The Muslims and the Hindus some
		together for the first fine in
		opposition to the British policies.
		Their demand was to treat torkey
		Daily and that the Khalita chould
		not be harmed Muslims fought with
		the British against the promise that
		not be haved Muslims fought with the British against the promise that they would not abotish the sacred
		places in privey but after seeing
		Kntish reaction post was they
	·	feared that Bontish would treat
		tirkey Bodly 80 og Mislim league
		and congress party conference
	,	was called to put forward their
		demands of the British
		to veep their province.
	. 1	Nehru produced a report in which
3	_( <del>p</del> )_	Nehro proposes a report in which
		he was made the head of committee and pat forward his demands.
		the These demands were
		India to be a federation.
		Minarda viente uses to be protected
		Minority rights were to be protected by reserving seats
	. *	He ignored the Muslim demand for
		Separate electorate.
		Muslims were quite angered by this
		proposed and they thought that
		they were being asked to nake too mary sacrifices. On journal Mis
		too many sacrifices. On journal Mis
		report monnied a few fundit
		donination and Muslin's nights
		UN .

	were ignored that produced that this report Jinnah believed that this report danged work together but this report danged his view. He called this an order to protect Muslim rights and safegual Muslim Interests Jinnah produced his 14 points in 1929.
3 (	Despite the opposition of simon commission, the british still managed to make a two volume report and they called for yound table contererces to discuss how india was to be governed.
	First round table conference was held in landon. Muslim league attended the conference bout congress stated that it would attend the conference if the British promised that whatever is agreed in the conference would be implemented by such promise was made and instead of attending congress started its mon-co-operation movement because congress was the largest party at that time, it was difficult to make important

	· · · · · · · · · · · · · · · · · · ·
de	cicion without them However
4	ere were some advences
· · ·	ne princes would be "increase
V 1:-	uber of seats if the indian
1.5	o-operated with
	5 - Effect as Car as Cha
	- NILLI CR
	piver a provincial status.
	piven a provincial status.
7	inah loft the conference thinking
the	inah loft the conference thinking at some grounds have been gained
	autorition of the contract of
- K	fler returning from the first wound
7	able conference, the congress menbers
L L L	ged gardhi to stop the non-cooperation
a	d to attend the next set of talks.
6	andha met with Irwin, even though
7.7	nston churchil thought that Gaodhi
i cl	and be invested as low was
100	and not be involved as he was
. 0.	prisoved not down discontinued
11	non much but mun veau Lea
1	prisoned for going against the hish rule but truin realized e importance of bringing conquers
100	the accisione Gonalus Trull
- Pa	ct was signed and Irwin agreed
1 1 1	release the congress prisoners and
	andhi agreed to call off his
1	n-co-operation movement.
	This conference failed because
<u> </u>	andh refused to recognize the
bx	andhi refused to recognize the oblems faced by the misorities
jn jn	the subconfinent.

Paper 1 – The history and culture of Pakistan

After the failur of the huo
MATTER TOP JACOB ST.
conferences, the third conference stood
little chance of success lord Gruin
had been replaced as vicerry by
had been replaced as vicerry by lord willington who was loss willing
to make said concessions and
started arresting people who were
in the A i the age of the including
involved in the ron-coperation including
Gardhi. des Mu British Prime Minister
Ransay Medonald anounced the
communal award in which Mustim
weightage was increased in Hindy
Dominant areas but Muslim majority
was decreased in Punjal and Buga
This conference was not fruitful as
and the second of the second o
well because I both the patrics
were not satisfied by the proposals
of British and Jinnah was not
even invited so he did not attend
the conference,

### Examiner comment - middle

(3a) The candidate was able to recall three facts about the All India Khilafat Conference and so gained three marks for this question. The answer was a little lengthy, however, and some of the information presented was not always relevant to the question.

### Mark awarded = 3 out of 4

**(3b)** The candidate understood the demands of the question but explained only one reason. The candidate therefore gained a mark at the bottom of Level 3. Some of the material presented was unrelated to the question.

#### Mark awarded = 5 out of 7

(3c) The candidate failed to focus on the key words 'how successful' in the question and proceeded mainly to describe each Round Table Conference. This part of the response therefore achieved Level 2 marks. At the end of their answer, the candidate focused on the failures of the Conference and was awarded a mark at the bottom of Level 3 for explaining one of these.

Mark awarded = 7 out of 14

Total marks awarded = 15 out of 25

## Example candidate response – low

Question	Part	
		Question 3
_3_	a)	When British came out victorious at the end
		of WW1, it put harsh conditions on Germany
		and anyone who gided with it, meaning
		Turkey would also be a vietim to these
		harsh conditions. Muslims of sub-continent
		were worried for the caliphate as it was
		of religious importance. They got together
	· · ·	and for a conjerence and demanded
<u></u>		there three things from Britain:
		1) Turkey should not be divided into parts
		2) 2000 of Caliphate should NOT be abolished
-		3) Muslim sacred places should not be
		harmed.
-		
	idλ	tilage related
	<b>6</b> 9	Them quidated
3		
3_	<b>6</b> )	In 1928, Motilal Nehru came up with a
3		In 1928, Motilal Nehru came up with a 'Nehru Report' to suggest the constitution
3		In 1928, Motilal Nehru came up with a 'Nehru Report' to suggest the constitution of India. In this report, there were
3		In 1928, Motilal Nehru came up with a 'Nehru Report' to suggest the constitution of India. In this report, there were several points which were harmful for
3		In 1928, Motilal Nehru came up with a 'Nehru Report' to suggest the constitution of India. In this report, there were several points which were harmful for
3		In 1928, Motilal Nehru came up with a 'Nehru Report' to suggest the constitution of India. In this report, there were several points which were harmful for the Muslims if they got accepted. Broads Cancer up ear These included that a
3		In 1928, Motilal Nehru came up with a 'Nehru Report' to suggest the constitution of India. In this report, there were several points which were harmful for the Muslims if they got accepted. Broads Cancer up ear These included that a
3		In 1928, Motilal Nehru came up with a 'Nehru Report' to suggest the constitution of India. In this report, there were several points which were harmful for the Muslims if they got accepted. Broads Careea up ear These included that a democratic system should be established, there should be joint electorate since thindus and Muslims were one nation, and
3		In 1928, Motilal Nehru came up with a 'Nehru Report' to suggest the constitution of India. In this report, there were several points which were harmful for the Muslims if they got accepted. Broads Caree up ear These included that a democratic system should be established, there should be joint electorate since thindus and Muslims were one nation, and he also suggested that Hindi should be
3		In 1928, Motifal Nehru came up with a 'Nehru Report' to suggest the constitution of India. In this report, there were several points which were harmful for the Muslims if they got accepted. Broads Cames up ever These included that a democratic system should be established, there should be joint electorate since thindus and Muslims were one nation, and he also suggested that Hindi should be the official language at lower luck
3		In 1928, Motilal Nehru came up with a 'Nehru Report' to suggest the constitution of India. In this report, there were several points which were harmful for the Muslims if they got accepted. Bassals Canses uppear These included that a democratic system should be established, there should be joint electorate since thindus and Muslims were one nation, and he also suggested that Hindi should be the official language at lower luck and replace urdu.
3		In 1928, Motilal Nehru came up with a 'Nehru Report' to suggest the constitution of India. In this report, there were several points which were harmful for the Muslims if they got accepted. Broads Caree up ear These included that a democratic system should be established, there should be joint electorate since thindus and Muslims were one nation, and he also suggested that Hindi should be

## Example candidate response – low, continued

	report which the Congress rejected. Jinnah
	then came up with his Famous 14 Points
 	in 1929. These were the most conclusive
 	1
	demands put by the Muslims to date.
 <u> </u>	
 C	Round Table Conferences took place to
 	discuss the simon lammission and suggest
	& solutions to the problem in sub-continent.
	·
 	& 1st Round Table conference: Congress did not
 	dalle de Timale and Muslim League
 	galford. Jinnah and Muslim League
 	Boy attended along with Princely States.
	Successful as separate electorate was
 	devided.
 	2nd Round Table Conference: Tinn ah anid
	Gandhi both attended. However very
	little was achieved due to Gandhi's
	Staunch stand that there were
-	no minority problems and longress.
	was the only representative of whole
	of B. India.
 	Succesful as full status was given to
 	NWFP, Orissa and Sindh.
ļ	3rd RTC. Tinnah and gardhi, both, did
 	not attend. Achieved very little. Only
 	report was finalized.

Paper 1 – The history and culture of Pakistan

## Example candidate response – low, continued

On the whole, I believe pound
Till 1 1 and did a soliton Ha
lable Conferences out not active the
Table Conferences did not achieve the
problem of the sub-continent. However,
minor successes were present in each
conference as in the 1st one, separate
electorate was decided In the 2nd
electorate was decided In the 2nd conference provinces of NWFP, Orissa and Singh
were given full status. And the 3rd
conference became the bases of the
Government Act of India.

### Examiner comment - low

(3a) The candidate was able to recall three facts about the All India Khilafat Conference and so gained three marks for this question.

### Mark awarded = 3 out of 4

(3b) The candidate failed to focus on the demands of the question and wrote at some length about the Nehru Report of 1928. This was not relevant as it simply described what the report contained. The candidate did manage to say that Jinnah's 14 Points were produced in response to the Nehru Report but failed to explain why. This meant the candidate was awarded a mark at the bottom of Level 2.

#### Mark awarded = 2 out of 7

(3c) The candidate failed to focus on the words 'how successful' in the question and simply described each Round Table Conference, occasionally identifying a success or a failure. To improve, they would have needed to develop this by explaining why the successes and failures occurred. There was some evidence of explanation following the description of the failure of the second Round Table Conference. As a result, the candidate was able to reach the bottom of Level 3.

Mark awarded = 7 out of 14

Total marks awarded = 12 out of 25

# Question 4

### **Question 4**

(a)	What was the 'Afghan Miracle'?	[4]
(b)	Why was Islamabad chosen as the new capital of Pakistan?	[7]
(c)	How successful was Pakistan in its relationship with the U.S.A. between 1947 and 19 Explain your answer.	999? [14]

## Example candidate response – high

4	a)	The "Afghan Miracle" happened during Lia-Ul-Hag's regime in December 1979. 80000 soviet soldiers entered
		Lia-Ul-Hagis regime in December
		1979. 80000 soviet soldiers entered
		Afghanfitan and established a
		socialist leader. Usa gave Patristan
	٠.	a lot of aid to fight the War.
		Mary retrugees come to Pahisten
		Many refugees come to Pahistan from Afghanistan and the number
		reached 3 million. Pakistan got lots
		reached 3 million. Pahistan got lots of aid to fight and its economy
		strenghtened during this time.
4	<u>[ط</u>	Karachi was an ill-planned city, where 2 million refugees went
		where 2 million refugees went
,		to in 1947. The already overburdeness
		to in 1947. The already everbordened health eystem and in Frantructure
		could not cope and the Ayub
		whan decided to make at new
		capital city.
		harachi was already a port and
		was an industrial city. It it was
		I still a capital it would be trad
		hard to manage the country due
		to poor management in the city.
		Thus Ayob decided to change
		the Capital.
		Another reason was that if karachi,
		which is in sindh, was still the
-		•

<u> </u>		
		capital, the people would think that
		capital, the people would think that Shalh was being more developed than other provinces. Therefore,
		than other provinces. Theretore
		he de cided to build a new city,
		The declared to bottom at plan at 1
		that would be independent of
		any province. Thus he build Islamabad
		any province. Thus he built Islamabase and made it the Capital.
4	(2)	There were many successes as well
		as uncoccenes. Daring the 1962 Indo-
		China war the Us copplied weapons to fight India, to fight the communicity
		to fight India to fight the communist
		China linne toutintan and India are
		China since Pakistan and India are rivals, Pakistan hated this.
		Divine the 1921 was Palitite collect
	-	1)1 to be at the 1210 18 oct
		Us to neg a. me ust and to
		Powing the 1971 war, Pahistan as hed  Us to help it. The UsA did not  help it even though they were on  friendly when Pahistan list the  war it left (eato and due to  this relations worsened.  In 1985 the Presser Amendment was
		late of the condition to
	-	MO I LE
		This relation worsened.
		In 1985 the renter threndment was
		· passed which said That the UI
		would not help a country, which had
		In 1985, the Presser Amendment was passed which said that the Us would not help a country, which had or was developing nullear weapons, through and During the Afghan
		through aid. During the Afghan"
		miracle. This was ignored but after the war ended, it itopped the
		the war ended, it itopped the
		of d. Pakistan tokal USA that India
		was also developing nuclear weapons.
		and used getting and The Us
		and was getting and The U's Egnoved takistan and relations
		worsened.
		Apart from the failure, there were
L		There were

	pertain successes. In 1950, Liaquat
	Ale whan was invited to BathUSIR
	and USA. Liaquat chose to go to
	the US which improved relations.
	the US which improved relations. In 1954 pahisten entered seato,
	an acapitation designed by Liestom
	Powers, thus the relations improved
	as USA was also present in this
	Organization.
	1979 Har 12112 Source of A Action
	Har 121
·	to fact a fit 1100 Palinten
` <u> </u>	10 Marie against Jik. Manistanis
·	In 1979 when UIIR invadred Afghanistan the UI gave maximum aid to Pakistan to fight against UISR. Pakistan's army was strengthened due to the US and it improved the relations
·	Us and it improved the lectorions
	to a great exten.
	In 1995, the Brown Amendment was
	passed in which the Pressber
	Amendment was revoked. The Us gave Pakistan the F-16's and also gave them weapons totalling to 388 million dollars which improved. The relations a lot. It was a huge
	Palistan the T-16's and also
	gave then weapons totalling to
	388 million dollars which improved
	The relations a lot. It was a huge
	1.311811
	In my opinion, the successes were
	In my opinion, the successes were more and they easily outweigh
	The failules ravistan and Us have
	Some rough times but overall the
,	relations have been great.

### Paper 1 - The history and culture of Pakistan

### Examiner comment - high

(4a) The candidate was able to recall three facts about the 'Afghan Miracle' and so gained three marks for this question. It was pleasing to note that the candidate focused on the foreign aid given to Pakistan rather than erroneously concentrating on the invasion of Afghanistan by Russia, as this was not the point of the question.

### Mark awarded = 3 out of 4

(4b) The candidate's response was good and explained two reasons for the choice of Islamabad, thus gaining a mark towards the top of Level 3.

#### Mark awarded = 6 out of 7

**(4c)** The candidate immediately recognised the importance of the words 'how successful' in the question. They structured their response accordingly, and did not simply describe the events in chronological order. For explaining and evaluating the successes and failures of the relationship between Pakistan and the USA, this response scored almost maximum marks in Level 4.

Mark awarded = 12 out of 14

Total marks awarded = 21 out of 25

## Example candidate response – middle

<u> </u>		
44	(4)	During the regime of zia the
		During the regime of zia the Americans weren't happy with him
		as Britis Bhutto was much pro-American.
		In 1969, the tanks of soviet union
		rolled into Afghanistan. This changed
		the view of America within one
		night and provided Pahistan with
		surphis aids to accommodate and
		support the Afghani Refugels. Huge
		amount of aid fell into Pakistan
		support the Afghani Refugels. Huge amount of aid fell into Pahistan so it Wald was the Afghan miracle.
		In which America changed its Stance of not supporting zia.
		Stance of not supporting zia.
	(6)	=45 the era of modernization,
		Islamabad was choosen as the
		nen capital of Pahistan. Previously
		it was harachi, but in order
		to get support from the Panistanis
		the government thought it letter
		the government thought it letter to introduce a much woodernised
		capital. So Islamabad ~as choosen.
		= Islamabad was constructed
		with huge efford and it was

1	piotted with the modern architecture.
Services on service - season or	New buildings and mordern facilities
	were build. So Islamabad was
Merc of the Control o	chosen as the new capital to make
AND THE RESERVE OF THE PARTY OF	the area for government in an extreme
	mordernized Location and safe location.
Annual and the second of the second	-karachi had been old and there
- A-B-A	vers need to enforce great changes
	to keep the capital up to modernisation
Automotic (SZSMYCKIS - MICHONALIA M Autom	so Islamabad was brild to as
	a complete modern one to give
	the nation as a new capital.
· · · · · · · · · · · · · · · · · · ·	satisfying them by making it
	with extreme cave and modern tactics.
(6)	-Pahistan in its relationship with
	USA, had many troughs and
	crests.
	- In 1950, when soviet Union muited
"	Pahistan to Mosscon, USA took
	immediate step being an enemy
	immediate step being an enemy of USSR. USA then invited Pakistan
	to washington. Panistan opted to
	opt to U.S.A, this brangh good
	relections as U.SA was Panistan's
	chince over USSR.
	- During 1950's Pahistan joined
	many and common by
	AMERICA. SECTES LIDICO SEATO
	and CENTO were the major
	and CENTO were the major ones- So Pahistan was able to
	build good relations with USA as
# 17A 16 #F/000 B (0004 #F % 77 FF) 349 00 8 8 4 4 5	USA gare Pahistan aids while
TO SECURE 1 1 1 1 1 1 1 1 1 1 1 1 1 1 1 1 1 1 1	USA gare Pahistan aids while Pahistan supported USA against
The second secon	Sopporte of . Som etgans

	Soviet union.
	- Pahistan being an ally of USA
	- Pahistan being an ally of USA helped it to build an Arpess
	airbase at Peshawar. USA used
	it to spy over soviet Union. Dring the 'U-2 affair,' soviet union
	the 'U-2 affair,' soviet union
	threatened Pakistan to stop such activities of supporting the USA. But
	activities of supporting the USA. But
	Pahistan remained firm and thus the relations were at peak with
	the relations were at peak with
	0374.
	- However, there were events which
	badly affected the relationship  of Pahistan and USA.  Diving the war of Pahistan  and India, US H europosed put  an arm embargo on both countries.  Pahistan depended on VSA's hiso  this affected it diversely and  it brought bad relations between
	of Panistan and USA.
	- Ovring the war of Panistan
	and India, USA eldiporsent put
	an arm embargo on both countries.
	rahistan depended on VSHS 450
	this affected it diversely and
	it brought bad relations between
	- Dunne The Nuclear Power activities
	- During the Nuclear Power activities  Of India and Panistan. USA  made the pressien Amendment
<u> </u>	1  0  0  0  0  0  0  0  0  0
	to give any economic aid to Pahistan. This badly affected Pahistan's comme braight their relationship
	To got any economic aid 10
	Political Comments of the CTER
	the teams braight their relationship
	est a steala.  - During the 1848101s, 1962, India and Chiha var, v.s.A  gave full support to India. This angered Panistan as
	mad Chibe war USA
	pacace full connect to Inchic
	These cancered Parates Cus
	I will our letter 1 se wising as

Paper 1 – The history and culture of Pakistan

ISA should have taken any
suggestions from Pahistan before
giving huge support to Panistan's
bitterest enemy India. So relations
neven't successful.
= In the nutshell, Pahiltan have been
a huge supporter of USA and some countries even critisised to
some countries even entisised to
by calling Pahistan WA's myht hand?
But there have been themacyon
times when Palistan have felt
betrayed by the WA and at
the same time USA have
helped Pahistan to a great extend
but mostly for its own meanings.
So relations are great as hell 1 as
but at the same time distorstful.
* The poctrine of capse as unfair law
fuelled hatred for British.

### Examiner comment - middle

(4a) The candidate was able to recall two facts about the 'Afghan Miracle' and so gained two marks for this question.

### Mark awarded = 2 out of 4

(4b) The candidate's response was good and they were able to explain one reason for the choice of Islamabad, thus gaining a mark at the bottom of Level 3.

### Mark awarded = 5 out of 7

**(4c)** The candidate recognised the importance of the words 'how successful' in the question and structured their response accordingly. For explaining the successes and failures of the relationship between Pakistan and the USA, this response was awarded a mark in the middle of Level 4.

Mark awarded = 11 out of 14

Total marks awarded = 18 out of 25

## Example candidate response – low

Question	Part	
		·
4	(0)	The At ghan Mirache fook Mane in
		Afghanis Fan when it was Zig - al Hogz era
		of the perug Mestaly to At this time, the
		South uninwas trappy to take over
		A hophanist on soon, taules started voling My.
		I've miracul was that every though the
		A Forher were not train no and the somet
		andon on the other hand was a suson
	•	power, and still, they could not tell may
		Arghanis Fan.
	c\.	Islamated was chosen for the courter this situated at every & helpful place.
	- Car	Capital Holling from a filler
		The chapted of avery balot of
		the
		THIS Place was also was thosen because
		of there was a lot of space and so the
		city could be planned partectly.
		Alsga It was 8/ fuated beforeen
		3 Pronthage and it was cities like per howar
		3 Pronthaggand it has cities lite perhanar Taxila and hahave nearby, which is fortunde
	(6)	The Kelationship between Kellerstand
	<u> </u>	the U.S.A has differed over the years
		by overall, it was good. Tales talk and
	_	U.S. It had trade agree mevity which head
		The Relationship between Policistanand the U.S.A has differed over the years but overall, it was good. Falus teem and U.S.A had trade agree ments which read to peaceful relations and benefits to both
		Guntares.
		During I fleght times the 11 ( 15008
		During affreult times the U.S was helpful enough to provide Palerstan with house
L		- England to 1 Mare land with home

<u> </u>		
		Hid which got the country the runte
		- I Plant I I I I I I I I I I I I I I I I I I I
		Same dyraceut times. The U.S also
1		Aid which got the country the ought Some difficult times. The U.S also Provided Palcosteen with loans,
		provosco raco para with a way
		•
		1111
		2 ra's period of rule, but thee settled
	١.	The report of will be I Head & CDAMA
	<del></del>	2/23 por 1000 + and 1000 por 1000 por 1000
		down undlater on, swerved was quite
		to delighted to hear that Paleiston
		1000 - 1000 25 E 16 EM 100 - 1010 116 1
		had ordered 28 F-16 Fighterous. U.S.A
		also provided Pakisfan with mill tary
		egin ment worth
		X 200 - VIII - D W // C C LANGOUA OF
		4 288 Millish. During The all growth of
		Benazif, The relations were quite good
		as she
I	1	

### Paper 1 – The history and culture of Pakistan

### Examiner comment - low

(4a) The candidate was able to recall one fact about the 'Afghan Miracle' so gained one mark for this question. It was disappointing to note that the candidate failed to focus on the foreign aid given to Pakistan and concentrated too much on the invasion of Afghanistan by Russia, which was not the point of the question.

### Mark awarded = 1 out of 4

**(4b)** The candidate's response did not give any reasons for the choice of Islamabad and so gained a mark at the bottom of Level 2. To improve they needed to avoid generalisation and demonstrate greater subject knowledge.

### Mark awarded = 2 out of 7

(4c) The candidate failed to recognise the importance of the words 'how successful' in the question and simply described some of the events that occurred between Pakistan and the USA. The answer contained generalised statements that did not show a detailed understanding of the relationship between the two countries. As a result, the candidate scored a mark at the top of Level 2.

Mark awarded = 6 out of 14

Total marks awarded = 9 out of 25

# Paper 2 – The environment of Pakistan

## Question 1

Example candidate response – high

(a) (i) On the outline map of Pakistan Fig. 1 mark and shade two areas which experience low annual rainfall (125 mm or less).

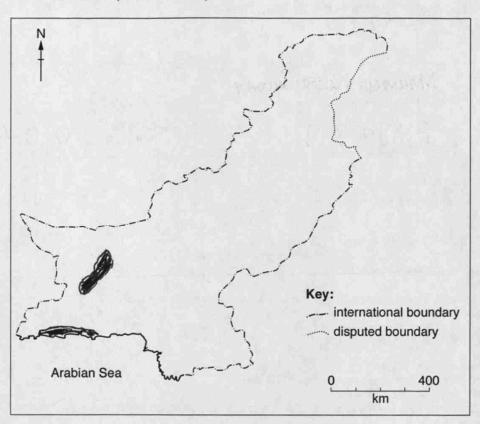


Fig. 1

(ii) Name the crop which is mainly grown in these areas of low annual rainfall.

(iii) Explain the difficulties for people living in areas of low rainfall.

(b) (i) Study Fig. 2 which shows rainfall data for two cities on the River Indus.

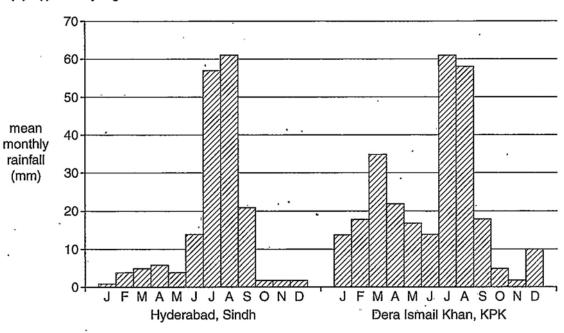


Fig. 2

A. Compare the amount and pattern of monthly rainfall in Hyderabad with that of Dera Ismail Khan.

more than 5mm while move than 12mm in D.1 Khan. In June the rainfall is about 12mm for both July and Augustane very wet with wetlest months for over 60mm (July for DI Khan and August for Hydrabad). Then rainfall decreases in september

October and November are dry December is mether in DI Khan. [3

B. Give three reasons for any similarities or differences in the two patterns of rainfall.

From December to May, rainfall is more in DI Khan
due to western depression

2 Film July and August, it is monsoon that causes a high reinfall in both of the cities

3 As D.1 Khan closes not have an inversion layer, it enjoys convectional currents in April and May but not so in Aydrubad [3]

	(ii)	Explain the effect of flooding on the local economy and transport links in communities along the River Indus.
		Flooding causes the destruction of crops thereby
		the local economy dependant on ferming is
		hurt Moreover livestack is also damaged thereby
		hurting the economy. Also flooding causes blocked
		roads, and the water is needed to be drained or
		else it may damage road. More Floock also
		help increase fertility thereby leading to beffer yield
		and recharge ground water supply which may be used later. [4]
(c)		e an example of a dry port and explain why it is located where it is.
		mple Lahore Dry Port
	Ехр	lanation Lahore is an extremely big city with a lot
	<u>C</u>	of inclustries. It manufactures a lot of thing a
	W	of inclustries. It manufactures a lot of thing or nich are needed to be exported. As It is away from
		a, dry ports are needed. This would also halp
		& investors to invest more Besides, I chove is the
		provincial capital of Punicula.

(d) It has been proposed that a new motorway should be built in Sindh from Hyderabad via Thatta to Keti Bandar on the Indus Delta, a town with a population of less than 25 000.

Explain why this motorway might be needed. To what extent would this proposal be possible?

This proposal is, without any doubts advantageous.

Doing so will help ket Bandhar's local industries to flourish as a new mearket may be explored. Also the unemployed people may move to Hydrabad for jobs to so unemployment clearecases. Also this will help encourage government to develop keti Bandhar Adjoing aneas, would also be benefitted. Raw materials from keti Bandhar will be used by inclustries in Hydrebael. Also the population of keti Banelher will be used by inclustries in Hydrebael. Also the population of keti Banelher as Pakistan is poor. This would also result in loss of agricultural land. Also the lack of skill makes the project difficult thill increase internal migration of

[Total: 25]

62

### Examiner comment - high

(1a)(i) In this question the candidate followed the instructions correctly, marking and shading two areas on the map. There are three distinct regions where rainfall is below 125 mm. A mark was awarded here for correctly identifying an area in one of the regions. A further mark would have been awarded if the candidate had shaded an area of a different region.

This candidate correctly identified an area within Balochistan. Fewer candidates correctly shaded areas in the other two regions of the map. A number of candidates confused named deserts with areas that experience rainfall of less than 125 mm or less. For example, the Thal desert was often shaded.

#### Mark awarded = 1 out of 2

(1a)(ii) Most candidates referred to secondary crops such as wheat. Here the candidate carefully reads the question and identifies the main crop as dates. This question tests knowledge of the maps in the course atlas that show crops, crops and cultivated areas, and fruit grown in Pakistan.

#### Mark awarded = 1 out of 1

(1a)(iii) In this question the candidate correctly identifies that facing extreme heat is a difficulty for people living in an area of low annual rainfall, and also correctly identifies that drought may occur. However, both these points are listed on the same line of the mark scheme as they are related ideas so only one mark can be awarded here.

Further marks could have been awarded if the candidate had given more detail and used more precise subject-specific language. The candidate needed to mention the lack of water for irrigation or that the type of crops that could be grown are limited because of this. For example it would not be possible to grow crops like rice.

### Mark awarded = 1 out of 3

(1b)(i)(A) This response shows the candidate looked at the amount and pattern of monthly rainfall in both of the cities as asked. They start by correctly comparing one period, from January to May, in both cities, followed by the statistic for June, correctly telling us that the rainfall is the same in both cities in that month. When comparing graphs it is important to make clear comparisons (candidates should imagine that the person who is being told the information cannot see the graph) to compare like with like (in this case the same month with the same month) and to give accurate and precise information. To be awarded the full three marks the candidate needed to tell us that both cities receive high or the highest amounts of rain in July and August, rather than comparing July in Hyderabad with August in Dera Ismail Khan.

Marks are only awarded for comparisons and not for general description or explanation of the graphs. Generally, marks are awarded for one illustration of one idea. For example, one mark is awarded for 'the amount of rainfall in June is identical in both cities', but saying 'the amount of rainfall in November is identical in both cities' would not be credited as well, although this is correct information, because it is the same kind of comparison.

#### Mark awarded = 2 out of 3

(1b)(i)(B), In responding to this question the candidate gains the full three marks by demonstrating a good knowledge of the reasons. Candidates in general gave more accurate responses to this part of the question. Most at least mentioned that both cities experienced monsoon rainfall.

#### Mark awarded = 3 out of 3

#### Paper 2 – The environment of Pakistan

(1b)(ii) The candidate correctly identifies that flooding causes the destruction of crops and livestock. These are similar ideas, and so one mark is awarded. The candidate also mentions roads being blocked and damaged by floods (again a similar idea). To be awarded further marks, the candidate needed to develop the good ideas they included in a more precise way. For example, that the farmer would lose money because of the crops/livestock being destroyed, or that the blocked roads meant that journeys would take longer. Another very good idea that could have been credited if it had been clearer and more detailed, was the increase in the soil fertility after a flood where alluvium has been deposited.

Some candidates moved away from the focus of the question and wrote about the effects on the national economy or the social effects on the local area, for example, the effect of flooding on housing. However, a number of candidates referred to the disruption of the electricity supply, telecommunications and the inability to send emails, phone customers, etc.

#### Mark awarded = 2 out of 4

(1c) The candidate's response here gained the full three marks for correctly identifying a dry port and giving the locational factors, as requested in the question.

#### Mark awarded = 3 out of 3

(1d) The candidate has kept their answer closely focused on this question and has included examples. There are a number of very good points about why the motorway might be needed, and a number of very good points about why the proposal might not be possible. The candidate is awarded Level 2, three marks. To gain higher marks, the candidate needed to develop more of the points made, and also needed to include arguments as to why the proposal may be possible. The response needs to clearly identify the reasons why the motorway is needed, then go on to say how far the proposal is possible (rather than raising these points together). The candidate also needed to develop their reasons for why the proposal may not be possible, and end with a clear conclusion.

Mark awarded = 3 out of 6

Total marks awarded = 16 out of 25

## Example candidate response - middle

(a) (i) On the outline map of Pakistan Fig. 1 mark and shade two areas which experience low annual rainfall (125 mm or less).

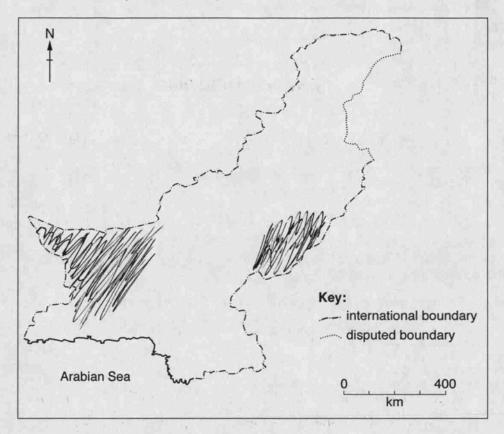


Fig. 1

(ii) Name the crop which is mainly grown in these areas of low annual rainfall.

Cotton [1]

(iii) Explain the difficulties for people living in areas of low rainfall.

People fare alot of difficulties because of low rainfall like there is less mater available for the jaumers and for the crops. There is less mater for the alomestic use like mashing clother and other. Because of low rainfall there is short pod[3]

(b) (i) Study Fig. 2 which shows rainfall data for two cities on the River Indus.

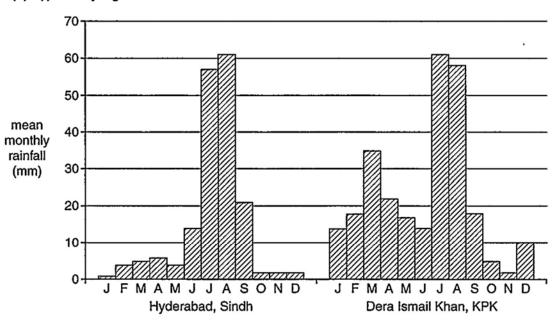


Fig. 2

 Compare the amount and pattern of monthly rainfall in Hyderabad with that of Dera Ismail Khan.

In both year about there is 1 to 5 mm meso monthy rainfall in the month from January to May. Then it increase from 15 to 6 mm in Jun, Jul, Aug. Then it become low in next four months. In Dera Ismail there is heavy rainfall 14 to 35 mm in month from Jan to Jun, Then in June and Aug there is heavy rain of 61 mm. [3]

B. Give three reasons for any similarities or differences in the two patterns of rainfall.

1 In June and August both cities have heavy rainful because of monsoon Season:
2 There is heavy rainful in month from Jan to May than Heyderabad because of this montaineous area:
3 There is less rainful in Oct to Dec in Hyderabad because of hot climate and Peara Ismailis cold area[3]

(ii)	Explain the effe	ect of flooding	on the	local	economy	and	transport	links	in	communities
	along the River	r Indus.								

There are alot of effects of flood on economy and transport. When the flood came are the farms and crops are destroyed which cause great loss to the farmers. Many valuables got drained in the flood and the roads get.

Covered with the flood water so that swhy transport stops and no one can move from one place to another. Many tarests are destroyed [4]

(c) Give an example of a dry port and explain why it is located where it is.

Example Faisalabad clryport	
01	
Explanation In Faischabad dryport there are alot	
of facilities. There is a good area for the storage	e.
of goods and when the goods are going to be	
transported in paisalabad anyports here check the	e.
value and quality of goods. They check that	
Onything may not be damaged.	[3].

(d) It has been proposed that a new motorway should be built in Sindh from Hyderabad via Thatta to Keti Bandar on the Indus Delta, a town with a population of less than 25000.

Explain why this motorway might be needed. To what extent would this proposal be possible?

This motorway is needed for alot of used uses.

like it will be used for transportation people.

can move from one place to another. If people will visit town through that motorway than it's population will be increased and motorway will attrack people towards the town. Many goods will be transported through that motor way Many.

Living will move and take goods from one.

Place to another easily. It will attract he inclustries to open there industries in the town because there will be a facility for them to transport things to other places. The town because of motor will because of motors.

### Examiner comment - middle

(1a)(i) Generally, the instruction to mark and shade an area is aimed at encouraging candidates to keep their shading within a specified area. This is because, without first marking out an area, the shading could stray too far outside the area the candidate intends. In this case, the shaded area in Balochistan is correct and remains within the area that can be credited. The other shading covers an area of desert, with the candidate thinking that this type of geographical feature is synonymous with levels of rainfall below 125 mm. More careful study of the maps in the atlas would have shown this as incorrect, so one mark is awarded here.

#### Mark awarded = 1 out of 2

(1a)(ii) 'Cotton' has been given as the main crop. However, cotton requires a lot of moisture, particularly early on in the growing process, so, while it is a crop that needs hot weather conditions, it would not be suitable for areas of low annual rainfall. While the question tests candidates' map knowledge, awareness of the crops grown in Pakistan and the type of growing conditions that dates require would have been useful here

#### Mark awarded = 0 out of 1

(1a)(iii) The candidate gains two marks for mentioning the lack of water for domestic use and that low rainfall is a reason for food shortages. A further mark could have been awarded if the candidate had included more detail and used more precise subject-specific language when writing about the difficulties people face when growing food. The candidate could also have mentioned lack of water for irrigation or that a lack of water limits the type of crops that can be grown.

### Mark awarded = 2 out of 3

(1b)(i)(A) This response shows that the candidate has described the graphs individually rather than making a direct comparison between the two. As a result, the candidate has not extracted information to illustrate their analysis. The candidate was right to look at specific periods of the year to identify a pattern, but the periods identified are not the same for both graphs, and again, no direct comparison has been made.

#### Mark awarded = 0 out of 3

(1b)(i)(B) The candidate states confidently that heavy rainfall in both cities is because of the monsoon and gains credit for this. However, to be awarded further marks, the candidate would need to develop their ideas on geographical location to identify the direct cause for the differences in the two rainfall patterns.

### Mark awarded = 1 out of 3

(1b)(ii) The candidate has made two good points about crops being destroyed and roads being covered with floodwater. The candidate could have improved their answer by being more specific about what was meant by 'great loss to the farmers', either by referring to the financial losses associated with floods, or by giving more detail about what happens when roads are flooded. The question asks for the effect on transport links, so consideration of how journeys take longer or become more dangerous would have been useful. Candidates need to make sure that they are not just repeating words from the question (in this case *transport*) because this could mean answers are not detailed or precise enough.

#### Mark awarded = 2 out of 4

(1c) The candidate gives a correct example of a dry port, Faisalabad, and gains a mark for this. The importance of careful reading of the question is illustrated here, because the functions of a dry port are given rather than the locational factors required by the question.

#### Mark awarded = 1 out of 3

### Paper 2 – The environment of Pakistan

### Examiner comment - middle, continued

(1d) A number of reasons are given as to why the motorway might be needed: to transport people from place to place, to transport goods, to attract industry. The candidate also develops one idea, so the response is awarded a Level 2, three marks. However, the candidate needed to address more than one part of the question, making more developed points, in order to achieve Level 3. Candidates in the 'Good' range often needed to address the proposal in the question more directly, and base their responses specifically on the geography of the places mentioned to avoid simply making points about why motorways might be needed in general.

Mark awarded = 3 out of 6

Total marks awarded = 10 out of 25

# Example candidate response - low

(a) (i) On the outline map of Pakistan Fig. 1 mark and shade two areas which experience low annual rainfall (125 mm or less). [2] Key: --- international boundary .... disputed boundary Arabian Sea 400 km Fig. 1 (ii) Name the crop which is mainly grown in these areas of low annual rainfall. .....[1] Explain the difficulties for people living in areas of low rainfall. People living in areas of low rainfall face a number of difficulties. Firstly they get short

(b) (i) Study Fig. 2 which shows rainfall data for two cities on the River Indus.

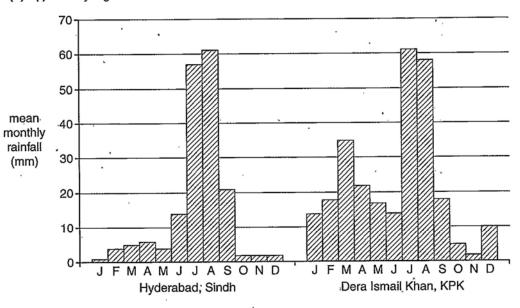


Fig. 2

A. Compare the amount and pattern of monthly rainfall in Hyderabad with that of Dera Ismail Khan.

There is a big difference. Firstly in January there is really very less amount of rainfall in Hyderabad whereas in Dera Ismael Khan, it is aprox. 13 mm.

The same is the case with all the starting menths of the year fainfall is much in DIK than that of Hyd. However there is much rain in Hyd in June and equal in August[3]

B. Give three reasons for any similarities or differences in the two patterns of rainfall.

Sindh is in the lower part of Pakistan and Hyderabad is located there with less amount.

Dera Ismael Khan is located in KPK, which is on more upper side on the map of Pakistan and River Indus is located and the currents come same, and so there is more rainfall in Tuly & August.

	(ii)	Explain the effect of flooding on the local economy and transport links in communities along the River Indus.
		Floods cause great damage Buildings, roads
		get destroyed Local economy also gets affected
		as then more money is to be invested in
		the mantainance. On the other hand, transport
		links in communities along the River Indus is
		also affected as floods destroy the roads,
		water is hold and so people also find it difficult
		to move . [4]
(c)	Give	e an example of a dry port and explain why it is located where it is.
	Exa	mple Hyderabad
		lanation A dry port is located in Hyderabad
	.a.	s the city's climate is and ie hot
		nd dry. Less rainfall is experienced,
	.ez	kept that of man soon season. The evenings
	.a	se windy and airy Cities are linked and
	be	tter opportunities are available. [3]

(d) It has been proposed that a new motorway should be built in Sindh from Hyderabad via Thatta to Keti Bandar on the Indus Delta, a town with a population of less than 25 000.

Explain why this motorway might be needed. To what extent would this proposal be possible?

The motorway might be needed in Sindh from

Hyderabad via Thatla to keti Bandar on the

Indus Delta as there are less roads or

highways present connecting major areas of

Sindh. So there is need of this new motorway

to be built as it will have numerous

benefits for the country as well as the population

It will be easier to travel and also in

Transportation of goods. Trade can happen

This will also create employment. This motorway

will also increase the country's economy,

though it will cost much in the building.

Ket The town has population by than 25000 so it [6]

[Total: 25]

### Examiner comment - low

(1a)(i) Although part of the two areas shaded by the candidate fell within two of the correct regions on the map, the full extent of the shaded areas fell outside the correct regions and so no marks could be awarded.

### Mark awarded = 0 out of 2

(1a)(ii) The answer given here of 'wheat' is a secondary crop, and not the main crop. The question asks 'which crop is *mainly* grown'.

#### Mark awarded = 0 out of 1

(1a)(iii) The candidate understood that an area of low rainfall will have insufficient water. What they needed to do to develop their answer was to consider why the shortage of water causes difficulties. The candidate could have gained marks here by thinking about how people cope with the essentials of living in an area with very little rainfall, and how this affects the different activities they have to carry out.

#### Mark awarded = 0 out of 3

(1b)(i)(A) The candidate understood that there is high rainfall in both July and August and they gained credit for this. To improve, the candidate needed to use the statistics when comparing this with the amount of rainfall in January. They also needed to give the statistic for the amount of rainfall in Hyderabad (they gave 13 mm for Dera Ismail Khan). Similarly, they needed to include more detail about the differing levels of rainfall in the early part of the year in Dera Ismail Khan compared to Hyderabad. It was clear, however, that the candidate was starting to look at the patterns of monthly rainfall over the year rather than just the amounts for each month.

### Mark awarded 1 out of 3

(1b)(i)(B) The candidate clearly considered how the geographical location might affect patterns of rainfall, but they needed to develop their ideas further. For example, they could have considered the monsoon rainfall occurring in particular areas.

## Mark awarded = 0 out of 3

(1b)(ii) The candidate gained a mark for stating 'buildings, roads get destroyed' and 'floods destroy roads', but, to gain further marks, they needed to include more clarification of the kinds of damage resulting from floods and precisely how this damage affects the local economy.

#### Mark awarded = 1 out of 4

(1c) Although the candidate correctly identified a dry port and gained a mark for this, to gain further marks they needed to give valid locational factors. There was some confusion as to the precise meaning of a dry port, with the candidate perhaps seeing this as something that was located in a hot, dry climate. There could have been a possibility of a second mark if the candidate had developed 'cities are linked' by explaining this is due to good road and rail connections. It is clear the candidate had read the question carefully and answered within their abilities and knowledge, because an example of a dry port, as requested, was given rather than a sea port.

### Mark awarded = 1 out of 1

(1d) The candidate refers to the places mentioned in the question and gives reasons why the motorway might be needed. Some of these have substance, and so they were awarded a Level 1, two marks. To gain higher marks at Level 2, the points made needed more development.

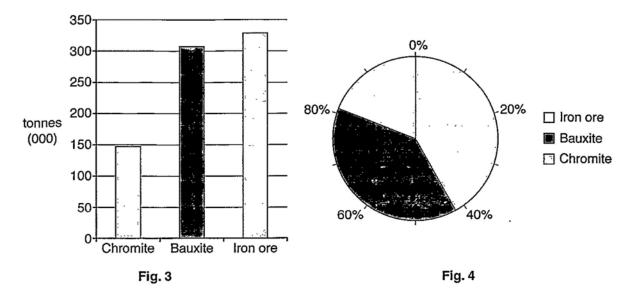
#### Mark awarded = 2 out of 6

#### Total marks awarded = 5 out of 25

# Question 2

# Example candidate response - high

2 (a) Study Figs 3 and 4 which give information about the extraction of three metallic minerals in Pakistan in 2010–11.



(i) How much iron ore was extracted in 2010-11?

325 tonnes 330 tonnes [1]

(ii) State the difference between the type of information being provided in Fig. 3 compared to that in Fig. 4.

Fig. 3 provides the exact amount whereas Fig. 4

(b) (i) Give one use for the mineral chromite and name one area where it is extracted in Pakistan.

Use Used as an alloy to make stabiless steel.

Area Balachistan [2]

(ii)	What are the benefits of extracting mineral resources for local people and the national economy?
	Extracting minerals would require labour
	force and thus provide employment. Mineral recour-
	ces are of high demand so it will boost economy.
	ed dolg oug cobber It borieton extract cob-
	per itself, it man to been to a place ti the
	regarded Exercise or Porside exchange borgeran
	can export these resources. As economy will boost, more
	development projects con be run helping local people. [4]
(iii)	Explain the effects of mineral extraction on the natural environment.
	Mineral extraction have some negative impacts
	on environment. The machinery weed may produce
	loud noise they happens noise pollution. Deforestation
	might take place to reach mines. There is land degradati-
	on due to digging and land might colleges too. The
•	essitiotui navont ed thoim et eou bear premition
	and streams resulting in politing them
:	
	······································

(c) (i) Fig. 5 is a diagram of a thermal power station.

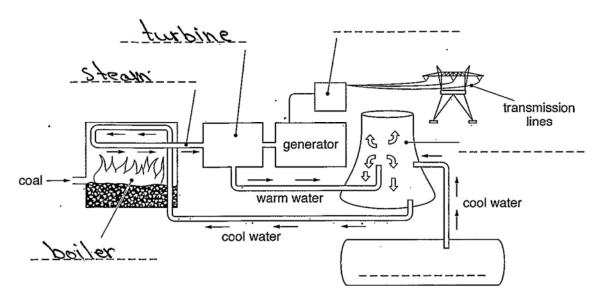


Fig. 5

Choose three terms from the list below and use them to label the diagram in three of the spaces provided.

reservoir transformer boiler turbine cooling tower steam [3]

(ii) Explain why burning fossil fuels in power stations is unsustainable.

It is unsustainable because fossil fuels.

are not renewable. They will run out at some stage.

They have deposits in earth but comeday these deposits will be exhausted. Then the fossil fuel that is burnt is gone, turned into smoke the cannot make fossil fuels as they are not und.

(d)

Pakistan Railways now carry less than 10 percent of Pakistan's passenger traffic and 5 percent of its freight.

To what extent is it possible to develop railways further in Pakistan? Support your answer by using examples you have studied.

Government must replace the old and useless

singles with new ones. Electric towns can be introduced unlike one foother so people will prefer then

The train coolins must have facilities and be more

comfor toble. But for all this, buge involument
is required. Government is already short of

copital and needs to alleate budget in other

copital and needs to alleate budget in other

copiects. The tracks are to be maintained or at

some places replaced as well They are old and

out dated Government can try to reduce ticket

prices to a nake rail ways more efficient. [6]

[Total: 25]

### Paper 2 – The environment of Pakistan

## Examiner comment - high

(2a)(i) Although the candidate looked at the correct chart and the correct area of the bar chart, for the mark to be awarded they needed to give the correct numerical value of 330 000 tonnes. A significant minority of candidates omitted the tonnes or the 000 tonnes in their response. It is essential that all areas of the graph are read carefully, including titles, axes labels and keys, as well as the numerical data represented.

#### Mark awarded = 0 out of 1

(2a)(ii) The correct answer was given in the form of 'amount' and 'percentage share'. A variety of responses were given credit, in order to allow for the different words that candidates used to describe the same concepts.

#### Mark awarded = 1 out of 1

(2b)(i) The mark was awarded for 'stainless steel'. Goods rather than processes gained the mark. Very few candidates were able to identify one of the correct areas for the extraction of chromite, i.e. 'Muslimbagh/Zhob (Valley)/Wad'. Although these areas are in Balochistan, this is a province, and mining for chromite does not take place over the entire province. Candidates generally need to be more specific and accurate when naming the different areas of Pakistan where different activities take place.

#### Mark awarded = 1 out of 2

(2b)(ii) This response was awarded three marks for 'provide employment' for a benefit to local people, 'gold and copper' as the named raw materials and 'won't need to import it (copper)' for the idea of reducing imports. A further mark could have been awarded if the candidate had been more specific. For example, with regard to 'export these resources', they could have included the idea of exports increasing, or that export earnings contribute to the balance of payments because the export of minerals is a source of foreign exchange. The candidate could have gained a mark if the idea of 'more development projects can be run helping local people' had been expanded to cite a specific project, for example road improvement.

### Mark awarded = 3 out of 4

(2b)(iii) This was very well answered, gaining full marks for four developed points. The candidate gave the source of noise pollution (loud noise from machinery), the reason why deforestation occurred (to reach the mines), that land might collapse too due to digging and that dumping waste in rivers would pollute them. It is important that candidates develop the points they make when answering questions that ask them to 'explain'.

### Mark awarded = 4 out of 4

(2c)(i) The candidate correctly identified three terms on the diagram.

### Mark awarded = 3 out of 3

(2c)(ii) One mark was awarded here, because, although the candidate made a number of points, they repeated the same point – that fossil fuels are non-renewable. The candidate needed to address other aspects of the unsustainability of fossil fuels. They should have considered not just the fuels themselves, but also the source, extraction and effects of using such fuels. The candidate could have gained another mark if they had expanded on the CO<sub>2</sub> emissions produced by fossil fuels which in turn contribute to global warming.

## Mark awarded = 1 out of 4

## Examiner comment - high, continued

(2d) This type of question requires the candidate to present developed arguments for and against a proposal or possibility and make a clear evaluation of those arguments. There is enough development here to award this Level 2, four marks. The argument presented about why the government should reduce ticket prices to make the railways cheaper (an argument for the possibility) as well as the point about the challenge of other budget priorities (an argument against the possibility) are the elements that gain credit. However, although the candidate states 'Developing railways is possible to some extent' the argument against the possibility of development is much more persuasive, i.e. there's no money to do it.

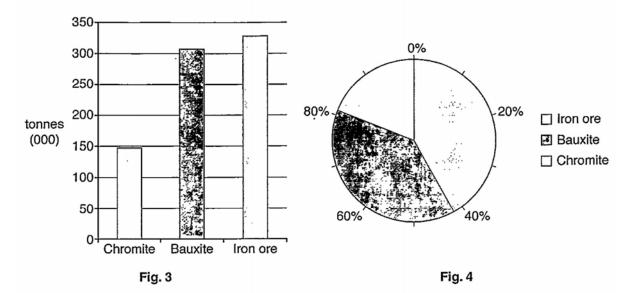
There were a number of points addressing the problems with the railways and what the government should do to develop them, but little which evaluated the extent to which development of the railways is possible (as asked by the question). This response is a very good example of a candidate who has presented points on both sides of an argument but failed to base their conclusion on clear evidence. More careful reading of the question, and more careful planning and organisation of points for and against the feasibility of development would have helped gain credit at Level 3.

Mark awarded = 4 out of 6

Total marks awarded = 17 out of 25

## Example candidate response - middle

2 (a) Study Figs 3 and 4 which give information about the extraction of three metallic minerals in Pakistan in 2010–11.



(i) How much iron ore was extracted in 2010-11?

330 metric tomes [1]

(ii) State the difference between the type of information being provided in Fig. 3 compared to that in Fig. 4.

Fig. 3 is a bar chart and Fig. 4 is a pie chart Fig. 3. has value in percentages. [1]

(b) (i) Give one use for the mineral chromite and name one area where it is extracted in Pakistan.

Use It is used in industries

Area Balahistan [2]

- (ii) What are the benefits of extracting mineral resources for local people..and the national economy?
  - There are many benefits of extracting mineral resources to local people as it would provide them with employment in the extraction of the minerals also in the includies of the minerals in which troy go for processing. The country's CDP would rise and to country would be able to pay off its debts or loans which to country has taken from other countries. Also to country would stop importing.

    Minerals hence, they would benefit from the extracted are [4]
- (iii) Explain the effects of mineral extraction on the natural environment.
  - The natural environment gets damaged securly when the miners dig up the land to make passages to go inside and extract, it areates noise pollution as they blook the racks which are there. The land which is then dug up for mineral extraction cannot be used for farming or any atter purpose. The land becomes unlevelled and it is hard to construct there. Also the huge depressions which are dug up can cause floods and ton it would be a [4] problem.

(c) (i) Fig. 5 is a diagram of a thermal power station.

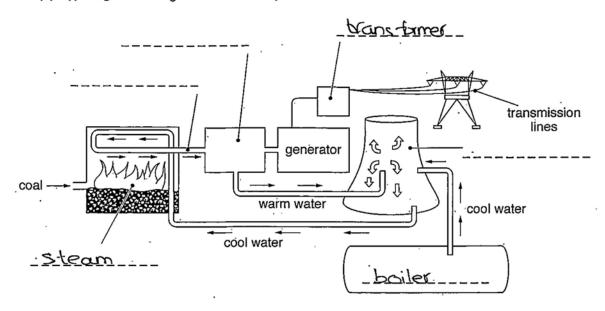


Fig. 5

Choose three terms from the list below and use them to label the diagram in three of the spaces provided.

reservoir transformer boiler turbine cooling tower steam [3]

(ii) Explain why burning fossil fuels in power stations is unsustainable.

Burning fuels in power stations is unsustainable because they cannot be used again. Buerstations shouldnot burn fossil fuels as truy even't being extracted and normore places have been discovered yet to extract fossil fuels. If they use fossil fuels in power stations then there won't be any fossil fuels left for the coming generation. Fossil fuels are very rare there days so we must protect them.

(d)

Pakistan Railways now carry less than 10 percent of Pakistan's passenger traffic and 5 percent of its freight.

To what extent is it possible to develop railways further in Pakistan? Support your answer by using examples you have studied.

Ralcistan Pailurays need to be developed in Palaistan more in those avecus especially where tore is rugged land so that area could come in some torm of use and had go to waste for eg. Baluchistan It is possible to develop railways as Palaistan's population is increasing and many people cannot afford to go by air to their respected destinations. Pailways would be efficient and cheap for torm Pailways in Palaistan can be made to county goods from one place to another since there aren't many good motorways in Palaistan except to some places like harabi, Latore, Islama bool and Pawalpirdi. Pailways should be developed in mountaineous areas where building of roads is difficult because of to [6] Climatic analities.

### Paper 2 – The environment of Pakistan

## Examiner comment - middle

(2a)(i) Although the candidate had been looking at the correct chart and the correct area of the bar chart, for the mark to be awarded they needed to give the correct numerical value of 330 000 tonnes. It is essential that all areas of the graph are read carefully, titles, axes labels and keys, as well as the numerical data being represented so that the correct answer can be given.

#### Mark awarded = 0 out of 1

(2a)(ii)The correct answer was provided in the form of 'tonnes' and 'percentages'. A variety of correct responses were given credit in the mark scheme. This was to allow for the different words that candidates could use to describe the same concepts.

#### Mark awarded = 1 out of 1

(2b)(i) The candidate needed to say *how* the mineral chromite was used in industries, e.g. furnace linings or making tools. The candidate needed to be more specific and accurate when naming the area of Pakistan where the mining activity for chromite takes place.

### Mark awarded = 0 out of 2

(2b)(ii) This was a good answer, demonstrating the candidate's knowledge in a well-organised way. A fourth mark could have been gained if the candidate had said more about the business opportunities for local industries and services, or how local industries could use the raw materials. This could have been achieved by developing the point about the processing industry being a source of employment for local people.

### Mark awarded = 3 out of 4

(2b)(iii) Two marks were awarded for the inclusion of rock-blasting, which creates noise pollution, and for mentioning the huge depressions that are formed when the land is dug up. 'Floods' were mentioned, but these are also a consequence of the land deformation and so are on the same line of the mark scheme as 'depressions'. Land not being suitable after mineral extraction for agricultural purposes or for construction was not credited by the mark scheme.

### Mark awarded = 2 out of 4

(2c)(i) With more careful study of the diagram, and more thought and reflection on the processes that take place in a thermal power station, this candidate would have gained more than the one mark awarded for 'transformer'.

### Mark awarded = 1 out of 3

(2c)(ii) More subject-specific vocabulary was needed in this response. The use of the term 'non-renewable' would have seen many candidates across all levels of ability gain credit. With a little more development of the idea of why there won't be any fossil fuels left for the coming generation (they will eventually run out or become exhausted and cannot be replaced), a mark could have been gained, as it is clear that the candidate understands the concept of sustainability.

## Mark awarded = 0 out of 4

## Examiner comment - middle, continued

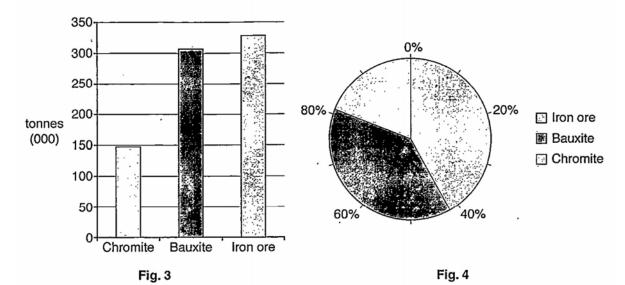
(2d) This response is an example of where the candidate has been restricted to a Level 2, three marks, because only one side of the argument has been addressed. The two points that are made supporting the possibility of developing the railways (a large number of people would use the railways and there are not enough roads to carry goods) are developed and valid, and also include examples. However, the remainder of the response concentrates on what should be done, through the building of railways, to develop mountainous/rugged areas such as Balochistan. To gain credit at Level 2, four marks, the candidate would need to address reasons why it is not possible to develop the railways. To gain credit at Level 3, the candidate then needs to give an evaluation of the reasons for and against and to conclude by summarising to what extent it is possible to develop the railways.

Mark awarded = 3 out of 6

Total marks awarded = 10 out of 25

# Example candidate response - low

2 (a) Study Figs 3 and 4 which give information about the extraction of three metallic minerals in Pakistan in 2010–11.



(i) How much iron ore was extracted in 2010-11?

Aroud 42.6, and around 325 60330 tonnes. [1]

(ii) State the difference between the type of information being provided in Fig. 3 compared to that in Fig. 4.

In type of information provided in fig 3 is in tonnes and in tog 4 the information is provided in percentage. [1]

(b) (i) Give one use for the mineral chromite and name one area where it is extracted in Pakistan.

Use used in different factories and isused insteeling.

Area Chagai. [2]

(ii) What are the benefits of extracting mineral resources for local people and the national economy?

The benefits of extracting mineral recourses for Local people and national economy would be that by extracting of minerals many things could be made of minerals so it would be beneficial for the Local people and by extracting mineral rather than importing it from other countries usuald be beneficial for the government economy.

(iii) Explain the effects of mineral extraction on the natural environment.

The effects of mineral extraction on the natural environment would be that the natural environment would be effected because it creates noise possition, air possitions the waste which is very much dangerous is not disposed of property due to lack of shauce so it is effecting the natural environment of palaietan.

[4]

(c) (i) Fig. 5 is a diagram of a thermal power station.

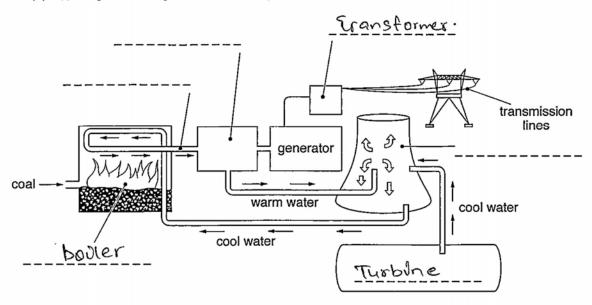


Fig. 5

Choose three terms from the list below and use them to label the diagram in three of the spaces provided.

reservoir transformer boiler turbine cooling tower steam [3]

(ii) Explain why burning fossil fuels in power stations is unsustainable.

Burning fossil fuels in power station Ds

unsustainable because there are lack

of resources for the power station of

the government should work outhus

how long will the power stations will

survice on burning of forsil fuels so the

governments hould have to work

on this project.

[4]

(d)

Pakistan Railways now carry less than 10 percent of Pakistan's passenger traffic and 5 percent of its freight.

To what extent is it possible to develop railways further in Pakistan? Support your answer by using examples you have studied.

It is possible to develop callways further.
In pawistan but the main protolen is
of tack of thrance, tack of government
support, tack of other ocsources there
are the things which has stopped to
chiefop the rawlways further. The government
of fablistan should work on teveloping
the railways system further because if
the railways would not be developed the
government toally would stop working
after wards so to avoid future problems
the government shouldbellop salways
the trade of patolstan through salways begetting effected

[Total: 25]

### Paper 2 – The environment of Pakistan

### Examiner comment - low

(2a)(i) For this answer, more careful reading of the question was needed. The key requirement was to calculate *how much* iron ore was extracted and to give an amount. The candidate needed to look at the bar chart which showed the amounts being extracted, make the calculation and then provide the numerical value showing the correct units. One answer only was required.

#### Mark awarded = 0 out of 1

(2a)(ii) The correct answer was provided in the form of 'tonnes' and 'percentages'. A variety of correct responses were awarded credit in the mark scheme. This was to allow for the different words that candidates could use to describe the same concepts.

#### Mark awarded = 1 out of 1

(2b)(i) Here the candidate tells us the places where chromite is used, but not what the use is, as required by the question. The candidate was also unable to identify any of the correct extraction areas, i.e. 'Muslimbagh/Zhob (Valley)/Wad'. Candidates generally need to be more accurate when naming the different areas of Pakistan where different activities take place.

#### Mark awarded = 0 out of 1

(2b)(ii) One mark was awarded for the idea of reducing imports ('extracting minerals rather than importing it from other countries'). Two more marks could have been awarded if the candidate had been more specific. For example, stating which minerals could be used to make things that would benefit the local people and being clearer about how reducing imports benefits the economy (reducing the national debt, for example).

### Mark awarded = 1 out of 1

(2b)(iii) The candidate was able to name a type of pollution, but more details and development of ideas were needed to gain marks. The candidate needed to say how the noise pollution was created, how the air pollution was caused, what kind of waste was not being disposed of properly and what was happening to the natural environment because of this.

### Mark awarded = 1 out of 4

(2c)(i) Two marks were awarded here for 'transformer' and 'boiler'. More reflection on the processes that take place at a thermal power station would have gained the third mark.

#### Mark awarded = 2 out of 3

(2c)(ii) A better understanding of the ideas around sustainability would have helped the candidate gain a mark. The candidate clearly understands that 'unsustainable' describes something that cannot be continued for a long time, but not how this relates specifically to resources and to ecology. They could have included an explanation of why there will be a lack of resources for power stations (because fossil fuels are non-renewable).

### Mark awarded = 0 out of 4

## Examiner comment - low, continued

(2d) With further development here, the candidate could have gained credit at Level 2, three marks, instead of the Level 1. The basic ideas are there; for example, the reasons why it is a problem to develop the railways further in Pakistan – the lack of finance, the lack of government support, the lack of other resources. However, these all need explanation to take the response into Level 2. The response could have been developed by saying, 'It will cost a lot of money to develop the railways in Pakistan, and because the government has to prioritise other projects, it is not possible for the government to invest in them because they don't have enough money for everything'.

Mark awarded = 1 out of 6

Total marks awarded = 6 out of 25

## Question 3

## Example candidate response - high

3 (a) Study Fig. 6 which gives information about the area of Pakistan under cultivation.

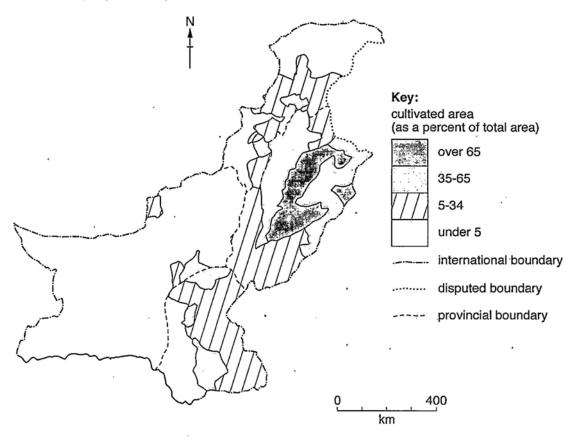


Fig. 6

(i) A. Name a district that has a cultivated area of over 65%.

B. How much of Faisalabad District is cultivated?

35 - 65 %

[2]

(ii) Suggest reasons why so many districts of Pakistan have a cultivated area of less than 5%.

Suggest reasons why so many districts of Pakistan have a cultivated area of less than 5%.

Settlements away from river have a very low population. There are either mountains or deserts that support very scare scarce population.

Many areas have no proper irrigation systems as there is not much need for water. These areas also do not support agriculture thus water is only given to 6 [3]

- (iii) Explain why agricultural land is no longer producing crops in many regions of Pakistan.

  Land that is ascigned for agriculture is to be used shrictly for agriculture only. Ciroming crops on the same land again and again without breaks rids the soil of it natural winerals. Thus crops are either grown properly. Farmers are mostly uneducated and do not know how much fextilizer to use and how to propexly grow crops.

  They are also poor and an not afford good fextilizer.
- (b) Study Fig. 7 which gives information about urban and rural population in Pakistan in two different years.

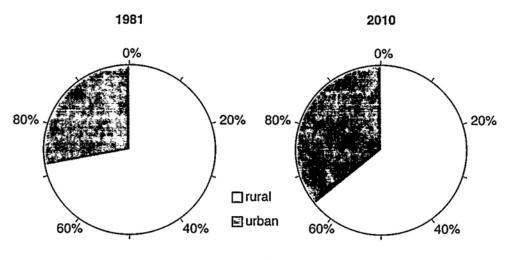


Fig. 7

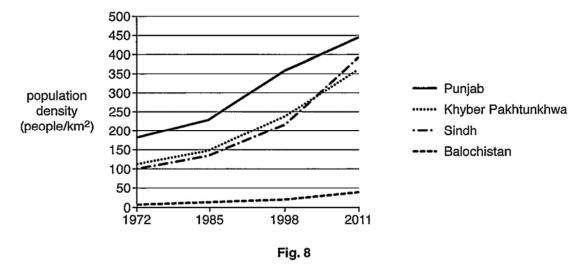
- (i) By how much has the rural population decreased between 1981 and 2010?

  Rural population has decreased by around 8%. [1]
- (ii) Loss of agricultural land is one reason for the rural population decreasing. Describe three other push factors that are causing people to move to urban areas.
  - 1 tirth Rural areas do not have / provide good services such as hospitals reducation etc.
    2 There is usually only one kind of job (e.g. farming) with low in come.
  - 3 Rural areas usually do not have good Infrastructure. Water, electricity of gas are humaniable 13

- (iii) Explain the effects on rural areas when large amounts of people migrate to urban areas.

  Rural axeas become less populated usually, it is men who migrate to cities. They leave their family behind that is left to take care of themselves without much money.

  However, if the imigrant has found a good job and sends enough money to his family, they can get better living conditions and the children can be educated. Economic situation of village improves.
- (c) Study Fig. 8 which is a graph showing the changes in population density for different provinces between 1972 and 2011.



Describe two of the main changes over time that can be seen in this graph.

1 Since 1972 to 1985, 1998, population has grown extremely rapidly in pur Punjab. Slowed down after 1998.
2 Till 1998, population grew in Punjab. After 1998, rate of growth of Sindh got more than that of Runjab [2]

## (d) Read the following two views:

The Government should spend more money on development projects in the least densely populated province in Pakistan. This province is behind in development.

The Government should spend more money on development projects in the more densely populated provinces. More people live there.

Which view do you agree with more? Give reasons and refer to places or examples you have studied to support your answer.

The government should definitely concentrate on axeas with less population: It is true that there axeas are still not developed property. People living in scarcely populated areas also deserve good living standards. Other than that if the area is developed, there will be less rate of inunigration and population will become stable. Along with development come hospitals, schools and good infrashature. This creates more jobs/ for skilled and unskilled labourers. Roads will encourage trade and the economic situation will improve. I think that the whole country should be equally developed so there is no extreme poverty or A. [6]

## Paper 2 – The environment of Pakistan

## Examiner comment - high

(3a)(i)(A) Lahore was the most popular answer, but unfortunately it's not correct. A few candidates were able to identify, from the map, a district that has a cultivated area of over 65%, and most of them gave Gujranwala or Multan. This suggests that candidates need to become more familiar with the location of places within Pakistan.

(3a)(i)(B) The candidate correctly identified Faisalabad District on the map and noted from the key that the cultivated area was 35–65%, gaining one mark for this. When candidates did not give the percentage unit they were not awarded the mark, because the question was 'How much of' so the answer needed to be in terms of a percentage, a share or a proportion.

#### Mark awarded = 1 out of 2

(3a)(ii) The candidate gained two marks for correctly identifying 'mountains' and 'deserts'. However, the answer focused on settlements away from rivers, rather than the reason why so many districts of Pakistan have a cultivated area of less than 5%. The thrust of the answer was that these areas have little water, and if the candidate had developed the idea of places being away from rivers, a further mark could have been gained. More careful reading of the question would have led to a more directed response, gaining the full marks available.

It would not have been correct to give lack of irrigation, waterlogging and salinity as the reasons why so many districts of Pakistan have cultivated areas of less than 5%. Equally, talking about 'less rainfall' without including something against which 'less' could be compared could not be credited as we have to ask the question, 'less than what'?

#### Mark awarded = 2 out of 3

(3a)(iii) The candidate was credited for correctly talking about 'overcultivation', that the growing of crops on the same land again and again without a break depletes the minerals in soil. There was potentially another mark in the first sentence about land use, where the candidate could have stated that land formerly used for agriculture is now used for housing or industry. None of the ideas about farmers in the last three and a half lines are creditable.

Many candidates gave good developed responses to this question, particularly around waterlogging and salinity. Candidates in the high range also talked about alternative uses for land, the migration of the workforce and problems with landlords

### Mark awarded = 1 out of 4

(3b)(i) In common with the vast majority of candidates, the correct answer was given and gained one mark. Very few candidates omitted the unit (%).

#### Mark awarded = 1 out of 1

(3b)(ii) This was very well answered, gaining maximum marks. Three push factors, those that force people to move to urban regions, were given: 'do not have/provide good services such as hospitals', 'low income', 'water, electricity and gas are mostly unavailable'.

Some candidates focused on pull factors (reasons why people are attracted to something) and so couldn't be credited. Some candidates needed to be more careful about the qualifying words they used; for example they wrote about 'no schools' in rural areas, rather than about the quality of the schools, and so couldn't be credited.

### Mark awarded = 3 out of 3

## Examiner comment - high, continued

(3b)(iii) This question was answered well and was awarded three marks. The points were explained and developed, giving a good illustration of what happens when large numbers of people migrate to urban areas.

This candidate also mentioned the positive effect on rural areas of remittances being sent back by the migrants who find work. Many candidates needed to think beyond 'decrease in population' (which wasn't credited) and reduction in agricultural activity/output. Some candidates responded by talking about the effects on urban areas, which, after analysis of both this question and question (b)(ii), suggests that candidates need to have a clearer idea about the definitions of *urban*, *rural* and *push* and *pull* factors.

#### Mark awarded = 3 out of 4

(3c) This question asks the candidate to describe two of the main changes over time, so the examiner is looking for major trends and patterns that span the entire period of the graph, from 1972 to 2011. The candidate breaks down the time period into phases, which does not illustrate a main change, and repeats ideas. This response couldn't be credited. The examiner was looking for 'All four have increased', 'Punjab KPK and Sindh all increased at a fast rate/the same rate' and 'Balochistan increased at a slow rate.'

#### Mark awarded = 0 out of 2

(3d) This type of question requires the candidate to provide a developed response that addresses both points of view and makes a clear evaluation. This response had the potential to reach Level 3 as the points made were clear, well developed and well organised. However, only one view was addressed – the first view, so the marks awarded were Level 2, three marks, which is the maximum that can be awarded when only one view is addressed. With an equally well-developed opposing view, along with evaluation and examples, this response would have reached the top of Level 3. This was a similar situation for many other candidates.

Mark awarded = 3 out of 6

Total marks awarded = 14 out of 25

# Example candidate response - middle

3 (a) Study Fig. 6 which gives information about the area of Pakistan under cultivation.

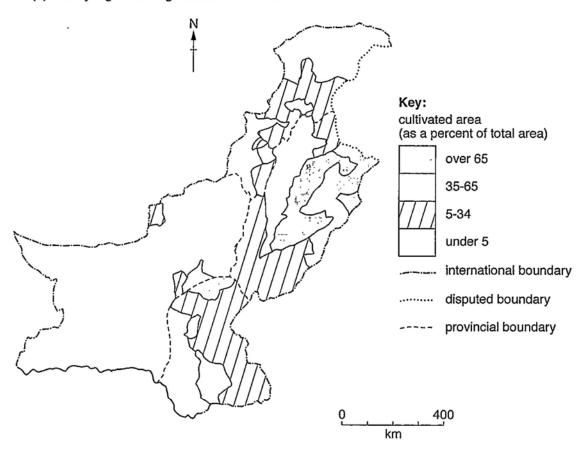


Fig. 6

(i) A. Name a district that has a cultivated area of over 65%.

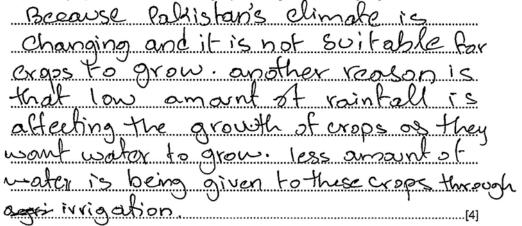
B. How much of Faisalabad District is cultivated?

.....[2]

(ii) Suggest reasons why so many districts of Pakistan have a cultivated area of less than 5%.

Because of the land of these areas are barren or have a difficult terrain of mountaineous areas. These areas lock in lader water supply as low rainfall is there and lade of rivers in some areas results this effect.

(iii) Explain why agricultural land is no longer producing crops in many regions of Pakistan.



(b) Study Fig. 7 which gives information about urban and rural population in Pakistan in two different years.

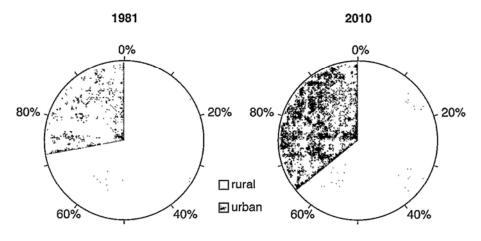


Fig. 7

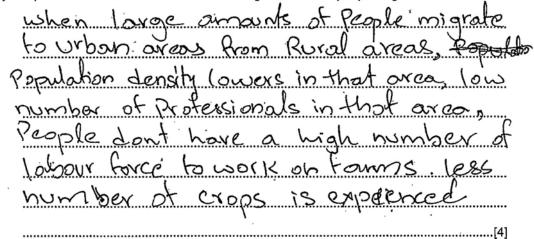
(i)	By how much has the rural p	opu	lation decreased between 1981 and 2010?	
	8% rural	0	pulation deereased between 1981 and 2010?	(981 - 2010) 20[1]

(ii) Loss of agricultural land is one reason for the rural population decreasing. Describe three other **push** factors that are causing people to move to urban areas.

unemplayment in Rural areas.

3 lack of income from forms or other Jobs to meet their requirment [3]

(iii) Explain the effects on rural areas when large amounts of people migrate to urban areas.



(c) Study Fig. 8 which is a graph showing the changes in population density for different provinces between 1972 and 2011.

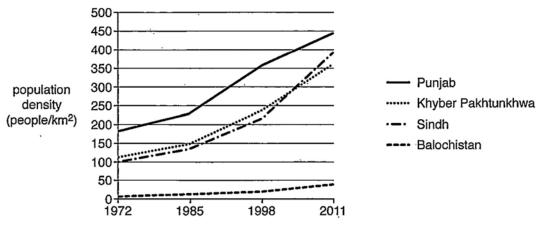


Fig. 8

Describe <b>two</b> of the main changes over time that can be seen in this graph.	en
1 Sindh had am a low population density to	sat
it is but how it has a high population den	sity.
2 Purjab Continues to have very high Popu	Jabion
density then other provinces.	[2]

[Total: 25]

## Example candidate response - middle, continued

## (d) Read the following two views:

The Government should spend more money on development projects in the least densely populated province in Pakistan. This province is behind in development.

The Government should spend more money on development projects in the more densely populated provinces. More people live there.

Which view do you agree with more? Give reasons and refer to places or examples you have studied to support your answer.

I agree with the first view because that government should spend more money on development projects in the least density. Populated province in Pakistan. This province is behind in development. The best example of this province i's balochistan. It is least density populated because no development is there it has an unstable climate and it has a hard terrain as there are mountains but it has the potential to bast the economy of Polician if government spend more money in developing this province, then People will have Job appoint nitios and they will migrate to balochistan to live.

### Paper 2 – The environment of Pakistan

## Examiner comment - middle

(3a)(i)(A) The candidate was right in identifying a district, Sialkot, but this was too far east to be a cultivated area of over 65%. Gujranwala to the west would have gained the mark for this.

(3a)(i)(B) The candidate correctly identified Faisalabad District on the map and noted from the key that the cultivated area was 35–65%, gaining one mark for this.

#### Mark awarded = 1 out of 2

(3a)(ii) This question about the physical geography of Pakistan was very well answered; a concise, comprehensive response noting that these districts of cultivation of less than 5% are barren, mountainous and have low rainfall. Correct terminology was also used.

#### Mark awarded = 3 out of 3

(3a)(iii) The candidate focused on one reason why agricultural land is no longer producing crops in many regions of Pakistan: the lack of water from rainfall and irrigation linked to climate change. This needed developing to consider the factors which cause land to no longer produce crops. As a result, no part of the response could be credited. However, the candidate had taken the right approach in writing the response as a series of points and reasons. This is what puts candidates into the 'good', rather than the 'high' range. However, more focused and thoughtful development of points specifically relevant to the question is necessary.

#### Mark awarded = 0 out of 4

(3b)(i) In common with the vast majority of candidates, the correct answer was given and gained one mark. Very few candidates omitted the unit (%) here.

#### Mark awarded = 1 out of 1

(3b)(ii) The candidate accurately listed three push factors: unemployment, drought and lack of income, and included some relevant extra information. This candidate started off by making the same mistake as many other candidates, i.e. giving pull factors, but recognised their mistake and went on to gain the three marks.

### Mark awarded = 3 out of 3

(3b)(iii) More thoughtful development beyond simply mentioning reduced population density in the area was needed. A mark could have been gained if the candidate had thought about the effects of this, for example, less pressure on resources and infrastructure. A mark was awarded for stating that fewer people are available work on farms. Another mark could have been awarded if the candidate had developed the last point about 'less number of crops experienced'. The candidate could have gone on to say 'with fewer people to work on the farms, there may be less agriculture' or 'the burden of work at harvest time increases for the people left behind'.

### Mark awarded = 1 out of 4

## Examiner comment - middle, continued

(3c) Marks could have been gained here with a more precise answer, using the language associated with the analysis of tables, graphs and charts. The candidate needed to direct the response more carefully towards the question – the *main changes over time* – taking a starting point of 1972 and ending in 2011. The candidate has read the key correctly, identified the provinces correctly on the graph, and recognised that there has been a change over time related to Sindh and Khyber Pakhtunkhwa. The candidate needed to say 'Sindh had a lower population density than KPK in 1972, but now, in 2011, it has a higher population density than KPK.' This could be written more concisely as 'Over time, Sindh has become more densely populated that KPK.'

The second point is not a main change, but something which has remained the same throughout the time period. The candidate would have gained a mark here if they had read the question more carefully and focused on the changes over time affecting all the four provinces. They could have stated that the population increased in all four provinces or noted that three had rapid increases and one a much slower increase.

#### Mark awarded = 0 out of 2

(3d) Much of the response was taken up with repeating the question material, and, although the candidate identified an appropriate province (Balochistan), the response continued with an explanation of why it is less densely populated, which is not the focus of the question. The part of the response that is relevant to the question begins on the third line from the end: 'If the government spends more money in developing this province then people will have job opportunities and they will migrate to Balochistan to live'. The idea is a good one, but it is not developed and so the response was awarded Level 1, one mark. With development of ideas, the response would have reached Level 2, three marks. This would have been the maximum mark as this candidate has concentrated on only one point of view. An undeveloped point addressing the other point of view in a similar way would have seen the candidate achieving a Level 1, two marks.

The candidate could have talked about people migrating from the more densely populated provinces, which helps to balance the rural and urban populations. This would have given the development needed to take the response into Level 2.

Mark awarded = 1 out of 6

Total marks awarded = 10 out of 25

# Example candidate response - low

3 (a) Study Fig. 6 which gives information about the area of Pakistan under cultivation.

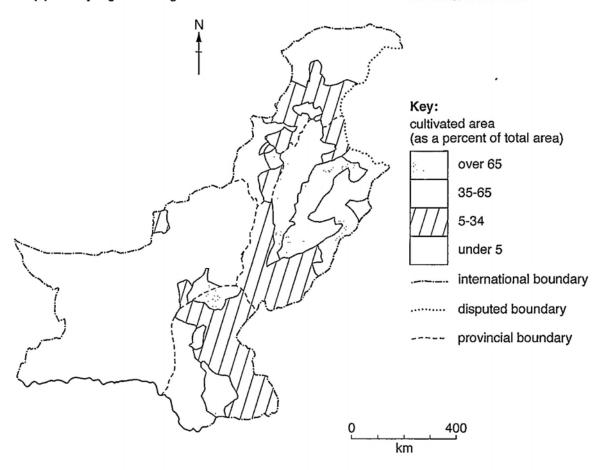



Fig. 6

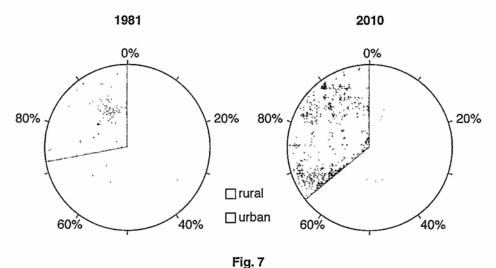
(i) A. Name a district that has a cultivated area of over 65%.

	Lahone.
	B. How much of Faisalabad District is cultivated?  35:/-65:/
(ii)	Suggest reasons why so many districts of Pakistan have a cultivated area of less than 5% The area which are under 5% are mostly
	Balochistan and Northern area, Gilgit, chitalk ct.
	The land in veven, the land is infavourable for cultivation. The know drawns all the coas.
	The weather is not force farmable.

(iii) Explain why agricultural land is no longer producing crops in many regions of Pakistan.



(b) Study Fig. 7 which gives information about urban and rural population in Pakistan in two different years.



(i) By how much has the rural population decreased between 1981 and 2010?

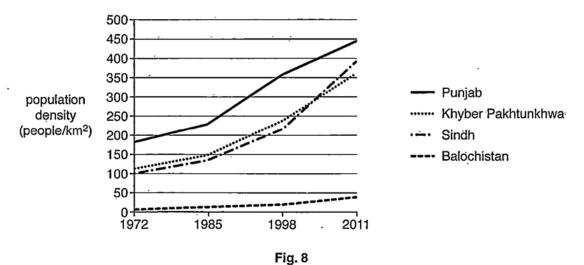
6.7. (F2.7 6.9.7. = 6.7.).	8.1.	.(72%		= 8%).		[1
----------------------------	------	-------	--	--------	--	----

(ii) Loss of agricultural land is one reason for the rural population decreasing. Describe three other push factors that are causing people to move to urban areas.

(iii) Explain the effects on rural areas when large amounts of people migrate to urban areas.

There will nothing left in rard areas, only
the old houses or dirtyness. That area
would be destroy by water logging and
selinity after the rain, as no one will be
there to look after the land. The land
will be unt unusefullness. There will
be any development after many
-
yeaus.

(c) Study Fig. 8 which is a graph showing the changes in population density for different provinces between 1972 and 2011.



Describe two of the main changes over time that can be seen in this graph.

1 The Punjob Population density is	high ou	1 it reaching
4 To knapesple / km² in 2011.	<u> </u>	
2. The Ballachiston population de		very bu
arili à below to Daille (km2 in		

### (d) Read the following two views:

The Government should spend more money on development projects in the least densely populated province in Pakistan.
This province is behind in development.

The Government should spend more money on development projects in the more densely populated provinces. More people live there.

Which view do you agree with more? Give reasons and refer to places or examples you have studied to support your answer.

T a wee with the first statement or victal:

The leaving their homelands and midseling.

The leaving their homelands and midseling.

The leaving their homelands and midseling.

The weak areas, the government development.

There is a large number of emigrants in

Linkan areas and the emigrants get unemityed.

The yout development increase amployments in

undeveloped pravinces the province must be developed.

The investment of Covernment in Populated Province will reduce.

The investment of Covernment in Populated Province will reduce.

The investment of Covernment in Populated Province will reduce.

The investment of Covernment in Populated Province will reduce.

The investment of Covernment in Populated Province will reduce.

The investment of Covernment in Populated Province will reduce.

The investment of Covernment in Populated Province will reduce.

The investment of Covernment in Populated Province will reduce.

The investment of Covernment in Populated Province will reduce.

The investment of Covernment in Populated Province will reduce.

The investment of Covernment in Populated Province will reduce.

The investment of Covernment in Populated Province will reduce.

The investment of Covernment in Populated Province will reduce the covernment in Populated Provi

#### Paper 2 – The environment of Pakistan

#### Examiner comment - low

(3a)(i)(A) Lahore was the most popular answer but unfortunately it is not correct.

(3a)(i)(B) The candidate correctly identified Faisalabad District on the map and noted from the key that the cultivated area was 35–65%, gaining one mark for this.

#### Mark awarded = 1 out of 2

(3a)(ii) The candidate demonstrated a good knowledge of the provinces that would likely have a cultivated area of less than 5%, and identified that the answer required was one based on physical factors. However, the language used needed to be more precise. Rather than talk about land being uneven, they needed to say 'hilly, mountainous or rugged' – all of which show the area is difficult to cultivate. Instead of saying the land is unfavourable for cultivation, they needed to say 'the land is barren' or 'the soil is infertile'. Snow on its own is not enough to make land uncultivable, but extreme cold temperatures are.

Using language that describes precisely what the candidate means, i.e. the subject-specific vocabulary required by the syllabus, would greatly help candidates in the Pass range to improve their marks.

#### Mark awarded = 0 out of 3

(3a)(iii) The candidate took an approach to this question that was similar to the previous one. They mentioned physical factors, such as dry weather, a shortage of water and extremely high temperatures. They then moved on to talk about lack of irrigation. This demonstrated that the candidate hadn't focused on the 'no longer producing crops' element of the question. Because there was no mention of the processes or factors that meant cultivation was no longer possible, no marks could be awarded.

#### Mark awarded = 0 out of 4

(3b)(i) This was correctly answered using the correct units and the candidate showed their calculation.

#### Mark awarded = 1 out of 1

(3b)(ii) This response demonstrated that the candidate was unclear about what was meant by push factors, as a variety of push and pull factors were given. One mark was awarded for the candidate mentioning 'shortage of healthcare facilities'. The candidate needed to talk about mechanisation of farms leading to unemployment, or unemployment in rural areas, as well as poor housing to gain another two marks.

### Mark awarded = 1 out of 1

(3b)(iii) There were hints of ideas in this answer that with more direction and precision could have gained credit. For example, if the candidate had said 'lack of skilled labour/fewer farmers to look after the land' this would have gained a mark. If they had said that there could be a 'lack of government interest in the development of rural areas' this would also have gained a mark. In the response of candidates in the Pass range, there is often some underlying knowledge; it is vaguely expressed and undeveloped to gain credit.

#### Marks awarded = 0 out of 4

### Examiner comment - low, continued

(3c) If this response had included the rates of increase for Punjab and Balochistan, the candidate would have gained both marks. However, their answer focused on the end point of the graph, the figures for 2011, rather than noting a fast rate of increase for Punjab and a slow rate of increase for Balochistan. The candidate focused on the two provinces that were most markedly different on the graph, so there is some indication that they were looking for main differences.

#### Mark awarded = 0 out of 2

(3d) The candidate developed their answer around rural-urban migration and the problems this caused the migrants, and how development of the less densely populated areas would help reduce both the migrants' problems and rural-urban migration. However, because only one point of view was addressed with developed ideas, the response was awarded Level 2, three marks. If the candidate had expressed and developed ideas that addressed the second point of view, they would have been credited Level 2, four marks.

Mark awarded = 3 out of 6

Total marks awarded = 6 out of 25

# Question 4

### Example candidate response – high

4 (a) (i) Study Fig. 9 which shows formal and informal sector employment in Pakistan over three years.

Sector	2008-09	2009–10	2010–11
Formal	26.7	26.7	26.2
Informal	73.3	73.3	73.8

Fig. 9

Which sector of employment makes up the largest share of the labour force in Pakistan over these years?

Informal sector employment [1]

(ii) Tourism is a service industry. Name two other service industries.

1 Insurance

2 Banking [2]

(iii) Study Figs 10 and 11 which give information about visitors into Pakistan in 1999.

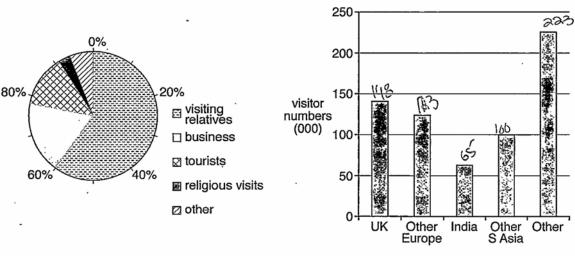


Fig. 10 Fig. 11

- A. What percentage of visitors into Pakistan was classed as tourists?
- B. What was the total number of visitors into Pakistan?
- C. Suggest **one** reason why more people visited relatives compared to visiting Pakistan as tourists

which is a threat to the lives of foreigness. [3]

(b)	(i)	Study Photographs A and B (Insert) which show airports in Gilgit and Chitral.
		Using the photographs and your own knowledge describe the problems in providing air transport in the northern areas of Pakistan.
		Det-Developing air transport in nothern areas is difficult
		due to rugged landscape and unsuitable topography. In
		mountainous areas, it is expensive to developing air transport
		Also, demand is not high for air transport as people
		earn low incomes and have a law standard of living
		making air trampert inconvenient in northern areas. [3]
	(ii)	Explain the advantages to Pakistan as a developing country of providing more air transport routes.
		Providing more air transport routes enables stimulates trade
		resulting in better pay balance of payments position- Gross Donotic
		Product will also increase as well: Also, industries will open up which
		will result in more jobs being created. More businesmen
		could travel which might attract investment. Tourism might
		increase as well resulting in more income for the locals. This
		will then result in a higher standard of living. Tourism could
		also result in more foreign exchange for The country. [4]
(c)	(i)	Name or describe a border crossing by road between Pakistan and a neighbouring country. Which country is linked to Pakistan by this road?
	,	Border crossing Karakaram Highway
		Country China [2]

(ii) How useful is the border crossing you have named or described in (i) for trade? Give reasons for your answer.

Since Polaton Border crossing is useful as this increases.

Since taketen Dorder Crossing is useful as this increases trade with China: Trading by road is cheaper and is a flexible form of transport. This will be benefitfal for the both the countries as standard of living will increase for the citizens and more could be exported contributing to the GNP of the countries. Industri Diplomatic relations could be improved China could invest in Pakistan which results in 1962. being created home resulting in law crime rates. [4]

(d) There are advantages and disadvantages to Pakistan of trading with different countries or groups of countries.

Read the following two views:

Pakistan would benefit from stronger trade links with China. There are more advantages to Pakistan in maintaining trade with EU (European Union) countries.

Which view do you agree with more? Give reasons and refer to places or examples you have studied to support your answer.

There are more advantages to Pakistan in maintaining trade with EU countries as This helps Patiotan getting occess to wider markets. Balance of Payments position is improved of the country.

Also, thee trade could be done with len sanctions hence increasing international competitives of the countries goods and services. Chances of war is then reduced with the European Union to thouse thousand, Pakistan would benefit from strong to the countries thousand to develop bade links with China is as China is as neighbouring country and it is cheaper and convenient to develop bade links with China: I agree with the statement that says those are more advantages to Pakistan in maintaing trade with European Union countries as dependence on other

[Total: 25]

### Examiner comment - high

(4a)(i) In common with the vast majority of the candidates the answer given was correct, and awarded one mark.

#### Mark awarded = 1 out of 1

(4a)(ii) Two correct answers were given for two marks. A wide range of service industries were named by candidates, demonstrating there was good understanding of what constitute services and the service sector.

#### Mark awarded = 2 out of 2

(4a)(iii)(A) This was clearly answered, with the correct figure and units given.

(4a)(iii)(B) The correct number of 000s was given to the basic calculation of 659 to give a total of 659 000. This demonstrates that the candidate had read the axis label carefully.

(4a)(iii)(C) Again, a clear, correct response here gives the candidate the maximum number of three marks overall.

Generally, candidates answered parts (A) and (C) well, giving the correct figure within tolerance and units at (A) and a variety of valid reasons, such as 'people work abroad and return to Pakistan to visit relatives.' Fewer candidates gave a correct answer for (B), with many candidates omitting the 000s from the visitor numbers, which meant they didn't get the mark.

#### Mark awarded = 3 out of 3

(4b)(i) The candidate identified that it is difficult to develop air transport in northern areas because of the mountains and was awarded a mark for this. More focus on what the specific problems were in providing air transport in the northern areas of Pakistan was needed here to gain the other two marks. The wording in the question, in conjunction with Photographs A and B in the Insert, should have directed the candidate towards problems caused by the physical geography and logistical issues, rather than general economic problems (although lack of funds for specified air transport improvements or new technology would have gained a mark).

#### Mark awarded = 1 out of 3

**(4b)(ii)** This was well answered and provides a very good example of the level of ability of those candidates in the high range. A key word in this question was *more* air transport routes, so ideas around 'increasing' should feature here. The candidate talks about 'stimulating trade', 'more businessmen' taking trips, 'attract investment' 'tourism might increase', thereby earning the full four marks available for this question. Other good points here were 'more income for the locals' and 'more foreign exchange'. The possibility that the provision of more air transport routes might affect the balance of payments and the Gross Domestic Product is more complex, and a development too far in this instance, so these points were not credited on the mark scheme for this question.

Most candidates gave precise and directed responses to this question, often talking about the types of products that could be exported, and candidates in the high range covered a wide range of points that were creditable on the mark scheme.

#### Mark awarded = 4 out of 4

(4c)(i) The border crossings were generally well known by candidates, with the Karakoram Highway and China the response most often given. Most candidates did well here, and this candidate was awarded the full two marks for their response.

#### Mark awarded = 2 out of 2

#### Paper 2 – The environment of Pakistan

### Examiner comment - high, continued

(4c)(ii) The candidate needed to evaluate how useful the crossing was to gain a reserved mark, so this could not be credited. The candidate did explain the other areas of the response, noting that trading by road is 'cheaper', that trade would 'increase' and that diplomatic relations would 'improve', thus gaining three marks.

Most of the candidates were positive about the benefits of the border crossings, particularly those that named the Karakoram Highway and China. Few candidates mentioned in connection with this crossing that the road was blocked/closed in winter.

#### Mark awarded = 3 out of 4

(4d) The candidate gave a developed argument that addressed the advantages to Pakistan of maintaining trade with China. They were able to offer some evaluation: 'there are more advantages to Pakistan in maintaining trade with European countries'. If there had been a developed argument that addressed the second statement about the benefits to Pakistan of having stronger trade links with the EU, rather than a series of undeveloped ideas, or ideas which were not completely valid 'free trade could be done with less sanctions', then the response would have been awarded Level 3. As it stands, the maximum mark that can be achieved is Level 2, three marks, because of the lack of developed argument addressing the second point of view. Development could have taken the form of 'the balance of payments is improved because Pakistan is able to export a number of different goods, such as sports goods and cotton textiles in large quantities, to a very large European market, which also means it does not depend on one country for its export sales.'.

Mark awarded = 3 out of 6

Total marks awarded = 19 out of 25

## Example candidate response - middle

4 (a) (i) Study Fig. 9 which shows formal and informal sector employment in Pakistan over three years.

Sector	200809	200910	2010–11	
Formal	26.7	26.7	26.2	
Informal	73.3	73.3	73.8	

Fig. 9

Which sector of employment makes up the largest share of the labour force in Pakistan over these years?

\_\_\_\_\_!n formal [1]

(ii) Tourism is a service industry. Name two other service industries.

1 Tele communications
2 Transport [2]

(iii) Study Figs 10 and 11 which give information about visitors into Pakistan in 1999.

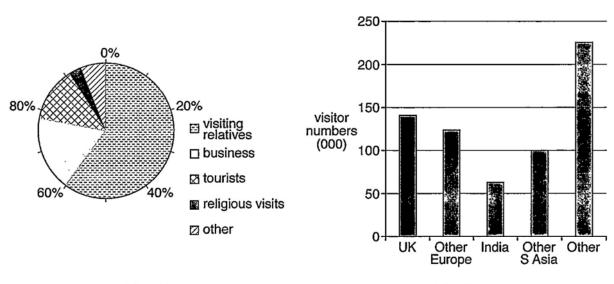


Fig. 10

Fig. 11

A.	What percentage of visitors into Pakistan was classed as tourists

13%

B. What was the total number of visitors into Pakistan?

650

C. Suggest one reason why more people visited relatives compared to visiting Pakistan as tourists.

This, many people do not come as a tourist in pokistan due to security reasons. [3]

(b) (i) Study Photographs A and B (Insert) which show airports in Gilgit and Chitral.

Using the photographs and your own knowledge describe the problems in providing air transport in the northern areas of Pakistan.

<u>They</u> o	ou many	problems	but on	e of the	main
reosen is					
land her					
peode					
hayash	climatic	condition	s. The	people in	aibit
ov chitral	on poor	people mai	inly so t	hey cann	ot offordisi
	•	' '	J	U it.	

(ii) Explain the advantages to Pakistan as a developing country of providing more air transport routes.

It is a part of central asia so many
Hight can come here to refuel and mony
people come as a tourist. It can also
offer to having trading links with country
in europe which do not have a seq. It
con also used in economy as many planes
come in Pakistan, so taxes could be recieved
Jon Hun. [4]

(c) (i) Name or describe a border crossing by road between Pakistan and a neighbouring country. Which country is linked to Pakistan by this road?

Border crossing .	Kavakovam	highway	
	١،	1 0	
Country	MAY		[2]

(ii) How useful is the border crossing you have named or described in (i) for trade? Give reasons for your answer.
It can used be for trading items in
pakistan which are not able here.
This road can also be for getting items
trading or exporting items to the chinese
population. It can be also used to
maintain good relation with them and
sou continuing trading with them. It also
can also be used if want to trade with [4]
There are advantages and disadvantages to Pakistan of trading with different countries or groups of countries.
Read the following two views:
Pakistan would benefit There are more advantages
from stronger trade links to Pakistan in maintaining trade with EU (European
Union) countries.
Which view do you agree with more? Give reasons and refer to places or examples you have studied to support your answer.
There would be more advantages it pakistan
trades with european countries because there would
more number of countries to trade with. It
could be also useful for maintaining good
relation with them and maintaining High
relation with them and maintaining High respect in the world market. The countries
could give us the items which one
not able in the pakistani market. It
would also enable tree trade between
different set of country. It would also
give more toreign exchange than trading
different set of country. It would also give more foreign exchange than trading with china. We would get foreign exchange from different countries. [6]
from different countries. [6]

[Total: 25]

#### Paper 2 - The environment of Pakistan

### Examiner comment - middle

(4a)(i) In common with the vast majority of the candidates the answer given was correct.

#### Mark awarded = 1 out of 1

(4a)(ii) Two correct answers were given here for two marks. A very wide range of service industries were named by candidates from telecommunications to repairs, demonstrating a good understanding of what constitute services and the service sector.

#### Mark awarded = 2 out of 2

(4a)(iii)(A) This was clearly answered, with the correct figure and units being given.

(4a)(iii)(B) This response was a good example of where the candidate had made a correct calculation, but needed to have looked more carefully at the axis label to give a correct answer of 650 000.

(4a)(iii)(C) This response was clear and correct.

#### Mark awarded = 2 out of 3

(4b)(i) One mark was awarded here for the idea that the size of the runway/closeness of the mountains restricted access to anything but small aircraft. The candidate needed to refer more to Photographs A and B in the Insert to describe more problems connected to the physical geography and logistical issues, rather than to local economic problems.

#### Mark awarded = 1 out of 3

(4b)(ii) One mark was awarded for the point about taxes. A key word in this question was providing *more* air transport routes, so ideas around 'increasing' should be mentioned. Two additional marks could have been awarded if the candidate had said '*more* people can come as tourists' and '*more* trade can be done with European countries'. Careful reading of the question might have enabled the candidate to earn more marks.

#### Mark awarded = 1 out of 4

(4c)(i) In this case the border crossings were generally well known by candidates, with the Karakoram Highway and China the response most often given. Most candidates did well here, and this candidate was awarded the full two marks for their response.

#### Marks awarded = 2 out of 2

(4c)(ii) This answer needed to include an evaluation of how useful the crossing was. Stating that the crossing increases trade and improves relations would have covered this and would have gained two marks. Another mark would have been awarded if the candidate had named goods that were imported/exported using the border.

#### Mark awarded = 0 out of 4

(4d) The candidate included some developed points that addressed the advantages to Pakistan of maintaining trade with EU countries. They were also able to give some evaluation: 'There would be more advantages if Pakistan trades with European countries'. If there had been a developed argument that addressed the second statement about the benefits to Pakistan of having stronger trade links with China, then the response would have been marked at Level 3. As it stands, the maximum mark that can be achieved is Level 2, three marks.

#### Mark awarded = 3 out of 6

#### Total marks awarded = 12 out of 25

## Example candidate response - low

4 (a) (i) Study Fig. 9 which shows formal and informal sector employment in Pakistan over three years.


Sector	2008-09	2009–10	2010–11	
Formal	26.7	26.7	26.2	
Informal	73.3	73.3	73.8	

Fig. 9

Which sector of employment makes up the largest share of the labour force in Pakistan over these years?

mfound [1]

(ii) Tourism is a service industry. Name two other service industries.



(iii) Study Figs 10 and 11 which give information about visitors into Pakistan in 1999.

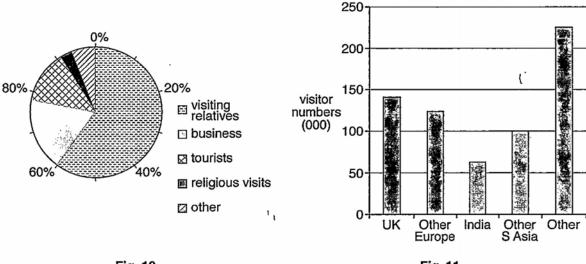


Fig. 10 Fig. 11

A. What percentage of visitors into Pakistan was classed as tourists? ിപ്പെട്ര ിര

B. What was the total number of visitors into Pakistan?

C. Suggest **one** reason why more people visited relatives compared to visiting Pakistan as tourists.

People of Palatran goes to different writing aperially to Its portunity leaving his pamily behind solly are the peop who mostly visit Palis (am and Pality).

(b) (i) Study Photographs A and B (Insert) which show airports in Gilgit and Chitral. Using the photographs and your own knowledge describe the problems in providing air transport in the northern areas of Pakistan. Purviding at teams pour of the northern areas of Yallitan. he pewalthy walds from neighbouring counties burigs queat climatic changes. The area is chilled with quear sonsweall which also distroys the is thepoul umains freeze never of the year that is dry other transport of defficient Explain the advantages to Pakistan as a developing country of providing more air transport routes. conomy. fieuthimou, the budin on coads will be highways will have low itiaffle as There will be an nicease ni people visiting falcition also, culling enchange any or (c) (i) Name or describe a border crossing by road between Pakistan and a neighbouring country. Which country is linked to Pakistan by this road? wakha Border crossing ..

How useful is the border crossing you have named or described in (i) for trade? Give reasons for your answer.

The border crossing with Afghants an can never be purposen as efficient and beneficial. To Parlitan because Afghants an and Paristan relations have always eleterorated and they main a deplonatic relations. Papistan is always on a fight with Afghants due to the higher is always on a fight with Afghants due to the higher is always on a factor. So it is very difficult to maritain good trade elith its thouse, if trading it possible wan it can being fulendly relations and the Paristan will have good balance of Payment.

(d) There are advantages and disadvantages to Pakistan of trading with different countries or groups of countries.

Read the following two views:

Pakistan would benefit from stronger trade links with China.

There are more advantages to Pakistan in maintaining trade with EU (European Union) countries.

studied to support your answer. Although it is true that here are more advantages to maint aining trade wilk EU would idicission more becourse. and the early down of Yathstan, bolli k each othir. Chika has alway bun has also ded. There is a also a upad whenever > Kara Koslom Highway . So tradina icial due to appaunde l'avaletiam flighway. Whulas WINTER and maybe in

Which view do you agree with more? Give reasons and refer to places or examples you have

[Total: 25]

#### Paper 2 – The environment of Pakistan

### Examiner comment - low

(4a)(i) In common with the vast majority of the candidates the answer given was correct.

#### Mark awarded = 1 out of 1

(4a)(ii) Here, examples of primary industries were given and so no marks could be awarded.

#### Mark awarded = 0 out of 2

(4a)(iii)(A) The candidate was not able to correctly calculate the correct percentage.

(4a)(iii)(B) A mark could have been awarded as the candidate had made the correct calculation. However they needed to look more carefully at the axis label to give a correct answer of 650 – 655 000.

(4a)(iii)(C) One mark was awarded as the candidate gave a good explanation: people who go to work in other countries and then come back to visit relatives.

#### Mark awarded = 1 out of 3

(4b)(i) This response shows that the candidate had a good knowledge of the weather conditions in the northern areas of Pakistan, but needed to direct that knowledge more closely to the question. One mark was credited for the 'great snowfall'. The candidate needed to refer more to Photographs A and B in the Insert to describe more problems that were connected to the physical geography of the northern areas of Pakistan and the logistics of air transport there.

#### Mark awarded = 1 out of 3

(4b)(ii) A mark was awarded for identifying the 'increase in the number of people visiting Pakistan'. However, the remainder of the response needed to be more directly linked to the question. The focus is on how providing more air routes could be an advantage to Pakistan as a developing country. We are therefore primarily dealing with the economic advantages of air travel. General description will not result in marks being credited, so statements such as 'more air transport routes will bring great efficiency to the country's economy' need to include much more specific content, such as 'more air transport routes will result in more business deals/more trade/more opportunities to export'.

#### Mark awarded = 1 out of 4

(4c)(i) The candidate was unable to correctly identify a crossing and associated country.

#### Mark awarded = 0 out of 2

(4c)(ii) Although the name of the border crossing by road with Afghanistan was not correct, the candidate was still able to gain marks here. Two marks were awarded, one for the idea of poor trading relations relating from security issues and one for the idea that friendly relations might come about if trading is possible. A further mark would have been awarded if the candidate had said how useful or otherwise the border crossing was.

#### Mark awarded = 2 out of 4

### Examiner comment - low, continued

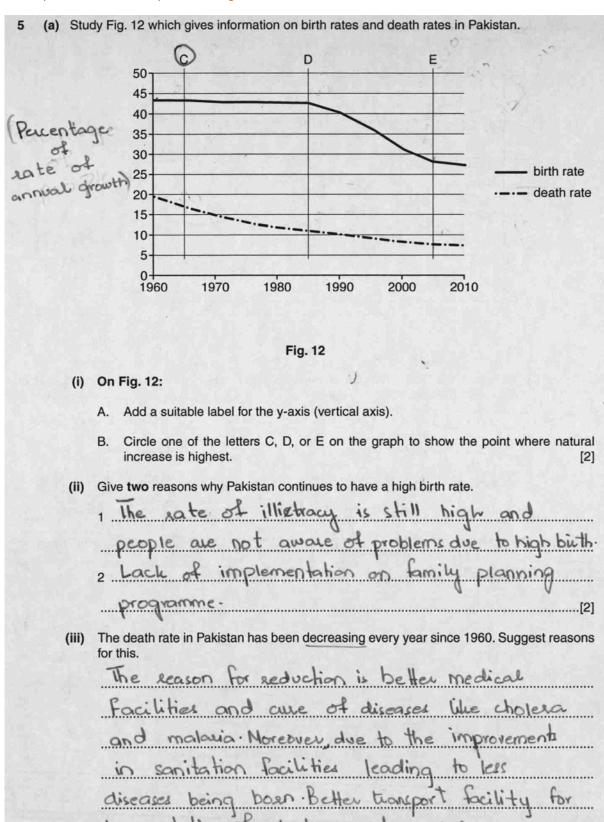
(4d) There are one or two undeveloped but valid and relevant statements here, which address the idea that Pakistan would benefit from stronger trade links with China. The remainder of the response consists of general description and is not focused sufficiently on the question. The statement at the end of the answer, which addresses the point of view about Pakistan and EU countries is slightly confused and so can't be taken into account. The response is awarded Level 1, one mark. Another mark would have been awarded if some development had been added to the idea of friendly relations and trade via the Karakoram Highway, for example 'both countries share friendly relations and so goods that are not produced in Pakistan can be imported from China via the Karakoram Highway.'

Mark awarded = 1 out of 6

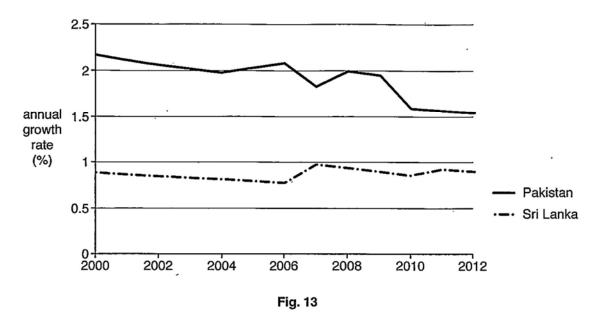
Total marks awarded = 7 out of 25

# Question 5

# Example candidate response - high



(b) Study Fig. 13 which shows changes in population growth rates for two countries between 2000 and 2012.



(i) Compare the main changes in the population growth rate of Pakistan with that of Sri Lanka between these two dates.

Since 2000 Pakistan's growth Rate had been 2-3%.
way more than 0.7% of Srilanka; due to
lack of literary but in 2006-2008 there has
been a decrease in Pakistan growth rate which
diopped to 1.7% honerer in 2006-2008 (ri lankas
growth rate has increased to 1%.

	(ii)	One of the factors affecting population growth is international migration. In recent years. Pakistan has experienced more emigration than immigration.
		A. What is meant by the term 'immigration'? The moment of people out of the country.
		B. Explain what has caused high levels of emigration and the effects of this on the economy of Pakistan.
		Emigration is the movement of people into Palistan.
		The Afghan refugees plus the emigration of the
		smal people in search of job opputanities or
		to meet their relatives However this causing housing
		problems leading to more squatter cettlements.
		Moreover, it leads to pollution and this leads to
		deep in the economy as more fonds are applied in
		there problems so less fonds are available for industry [5]
(c)	(i)	
		Sustainable population growth means the growth shoold in such a way which doesnot existant the envisonment [1]
		its soids of monday consists effectively the environment[1]
	(ii)	
		1 Housing problems, leading to more katchi abadi
		and squatter settlements.
		2 Culting of trees and clearance of brest to make
		roads and houses.
		3 Pollution and proverceouding and loss resources
		being available and increase rate of crimes. [3]

(d) Read the following two views about reducing the population growth rate in Pakistan.

The population growth rate is best reduced by family planning programmes.

The population growth rate is best reduced by increasing literacy for all, especially females.

Which view do you agree with more? Give reasons and refer to examples you have studied from Pakistan to support your answer.

I agree that by increasing literacy for everyone will be the best idea. Its literacy creates awareness amoung people that material possession are more important and they will be aware of the problems caused due to high birth rate. Tamily planning pragrammes such as "subz situs" and "chabi ka nishan" have been made but were not benefitted as people of rural awars do not understand these things. Therefore literacy especially for females will make them aware of the cansequences of high birth rate, which leads to unemployment and small, whom migration.

[Total: 25]

#### Paper 2 – The environment of Pakistan

### Examiner comment - high

(5a)(i) The candidate was not able to correctly label the y-axis, with 'per 1000 population (per year)' or 'average births and deaths per 1000 people'. They also did not gain the mark for identifying 'D' as the point where the natural increase is the highest.

#### Mark awarded = 0 out of 2

(5a)(ii) Two marks were given here for clear explanations as to why Pakistan continues to have a high birth rate. Overall, candidates demonstrated a good knowledge of the various reasons for this.

#### Mark awarded = 2 out of 2

(5a)(iii) Full marks were given here because the candidate gave four reasons why the death rate has been decreasing since 1960, for example: 'better medical facilities', 'cure of diseases like cholera' and 'improvement in sanitation facilities'. The majority of candidates commented on improvements in health care and improvements in food and hygiene, as well as the reduction in infant mortality, demonstrating a thorough knowledge of this area.

#### Mark awarded = 3 out of 3

(5b)(i) The candidate should have given more accurate figures for the start and end population growth rates for Pakistan and Sri Lanka to gain a mark. The question asks for a comparison of the main changes between the two dates. Candidates did not need to mention other dates within the overall range of 2000 to 2012, or break the overall range into shorter time periods, or give a description of every change or trend within those shorter time periods. Better data interpretation skills would result in an improvement in the responses to questions that address Assessment Objective 4 of the syllabus.

#### Mark awarded = 0 out of 3

**(5b)(ii)** This is an example of a good candidate who has confused 'immigration' (the movement of people into a country) and 'emigration' (the movement of people out of a country). Unfortunately, it is therefore not possible to credit any points in the response, although the candidate shows a good understanding of the problems involved when people move from one country/area to another.

#### Mark awarded = 0 out of 5

(5c)(i) This response could have earned a mark had it contained more development and thought. The candidate clearly understood that sustainable population growth was concerned with the relationship between population growth and the environment. More specific mention of issues such as use of resources could have been made; those candidates that referred to resources in their answer invariably gained the mark. Common errors such as 'population remains the same', 'population doesn't overburden the economy' or 'population can keep growing' demonstrate that improve knowledge of the importance of sustainable development (which is a theme across Paper 2) is needed.

#### Mark awarded = 0 out of 1

(5c)(ii) This was a very good response with attention being paid to the idea that social, economic and environmental problems increase: 'more katchi abadi and squatter settlements', 'less resources available', an 'increase in the rate of crime' and 'clearance of forest to make roads and homes'. All three marks were awarded.

Candidates who just mentioned 'unemployment' or 'crime' or 'housing problems' could not be credited, because these are all problems which exist in a society which is not experiencing unsustainable population growth.

### Mark awarded = 3 out of 3

### Examiner comment - high, continued

**(5d)** This is a good example of a response awarded Level 3, six marks. There are developed statements addressing both points of view. There is clear evaluation: 'I agree that by increasing literacy for everyone will be the best idea', and the content of the response supports this evaluation. There are also examples given of family planning programmes. The argument is presented clearly in an organised way.

Of all the part (d) questions, this question elicited the best answers. More candidates addressed both points of view with developed ideas than for other similar questions in the rest of the paper, and good examples were included. This meant that candidates were able to access the higher marks through the evaluation of two developed points of view.

Mark awarded = 6 out of 6

Total marks awarded = 14 out of 25

# Example candidate response - middle

5 (a) Study Fig. 12 which gives information on birth rates and death rates in Pakistan.

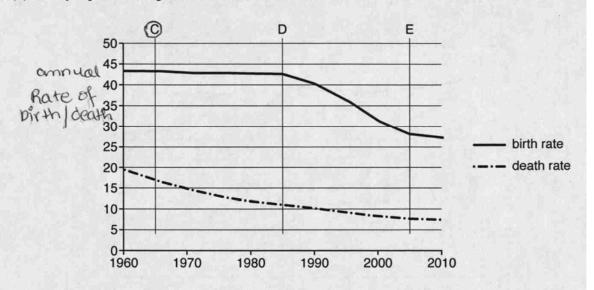


Fig. 12

- (i) On Fig. 12:
  - A. Add a suitable label for the y-axis (vertical axis).
  - B. Circle one of the letters C, D, or E on the graph to show the point where natural increase is highest. [2]
- (ii) Give two reasons why Pakistan continues to have a high birth rate.

1 Source	of inc	Ome.	for the	people	u°w	ing m	
rural	areas						
2 little	effect	of l	anily	planni	иа	Programm	25
in Per			J	-1		J	

(iii) The death rate in Pakistan has been decreasing every year since 1960. Suggest reasons for this.

Awareness of disease have spread across

Paties tan The elders lives are getting longer

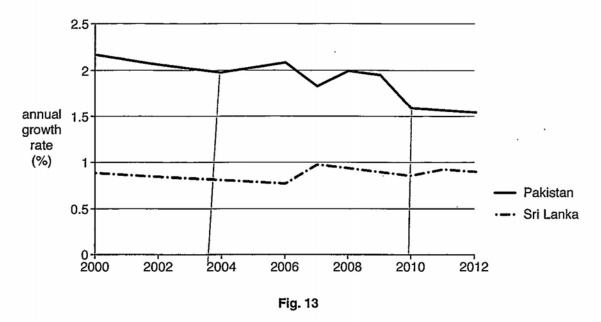
and decrease in cousin marriages which

cause deathly diseases to the child growth

of trees which effec counter attack pollution

and benefit man. [3]

(b) Study Fig. 13 which shows changes in population growth rates for two countries between 2000 and 2012.



(i) Compare the main changes in the population growth rate of Pakistan with that of Sri Lanka between these two dates.

Population growth of both Sti lanka and Pakistan is going at a gradual decrease till almost the end of 2003. The population growth of Pakistan is varying and is uneven till almost the start of 2010 whereas Sti lanka faces an increase and a gradual decrease till [3] 2010 Pakistan faces a gradual decrease after 2010 tul 2012 whereas si Sti lanka faces a a gradual increase till 2011 after which the population growth becomes constant till 2012.

- (ii) One of the factors affecting population growth is international migration. In recent years Pakistan has experienced more emigration than immigration.
  - A. What is meant by the term 'immigration'?

Mailing from one place to another temporarily

B. Explain what has caused high levels of emigration and the effects of this on the economy of Pakistan.

People come to wisit their families in Pakistan and/or they have their family homes here.

People come to shop in Pakistan for weddings etc. It has led to economic boost in Pakistan however, locals face

serious problems when the process of goods increase due to the increase of foreigners

in Pallistan.

(c) (i) What is meant by the term 'sustainable population growth'?

Growth of population which would't effect resources and the the population in the future. [1]

(ii) Suggest three problems that might be caused by unsustainable population growth.

1 Rapro deforestation due to growth in popu--lation to urbanize

- 2 Amount of resources not able to match the rapidly growing population.
- 3 If rapid growth in rural areas, then literacy rate of Palistan would increase monumen-[3] -taly otherwise the need for move education, entertainment and neclical centers which would burden Palistans economy.

(d) Read the following two views about reducing the population growth rate in Pakistan.

The population growth rate is best reduced by family planning programmes.

The population growth rate is best reduced by increasing literacy for all, especially females.

Which view do you agree with more? Give reasons and refer to examples you have studied from Pakistan to support your answer.

The population growth rate is best reduced by increasing. literacy for all is the view I agree with more as this major problem would be solved if females gained knowledge This is because, females are the ones who conclive the jand if she has knowledge, she would plan her family property. Another reason is that it education was provid--ed for all, they would see the world from a modern eye, not find prode in large families and proofitise the comtortable lives of this family rather than the number of people in it. family planning programmes benefit the people of payestan to a very minimal level as most of the population of Pakistan is illerrate they do not understand the purpose of not leaving more [6] children who could be a source of income through tu's and typers. The farming or ented also find it their outy to have an equally large family. Emphasizing and providing education for all would-if not this generation then the next-but eventually benefit them and the Pakistan.

#### Paper 2 - The environment of Pakistan

### Examiner comment - middle

(5a)(i) The candidate was not able to correctly label the y-axis, with 'per 1000 population (per year)' or 'average births and deaths per 1000 people'. This candidate also was not able to gain the mark for identifying 'D' as the point where the natural increase is the highest.

#### Mark awarded = 0 out of 2

(5a)(ii) Two marks were awarded for saying that children are a source of income for people in rural areas and that family planning programmes have little effect in Pakistan.

#### Mark awarded = 2 out of 2

(5a)(iii) A mark, or even two, could have been awarded here if the candidate had developed their ideas around 'awareness of disease has spread across Pakistan' and directed their response more closely to the question. It is not awareness of disease that has seen the death rate decreasing, but the curing of disease. If the candidate had named one of the diseases that had been cured, then two marks would have been gained.

#### Mark awarded = 0 out of 3

(5b)(i) This question asks for a comparison of the main changes between the two dates. The candidate approaches the reading of the graph in a similar way to many other candidates, without focusing directly on the question. Candidates did not need to mention other dates within the overall range of 2000 to 2012, or break the overall range into shorter time periods, or give a description of every change or trend within those shorter time periods, and could not be credited for this.

#### Mark awarded = 0 out of 3

(5b)(ii) The candidate needed a clearer understanding of the terms 'immigration' and 'emigration' to answer this question correctly. They also needed to read the contextual sentence regarding international migration more carefully, as this would have led them away from thinking about people emigrating from other countries to Pakistan. It was not possible to award any marks for this response.

#### Mark awarded = 0 out of 5

(5c)(i) The response clearly states the link between population and resources and the mark can be awarded.

#### Mark awarded = 1 out of 1

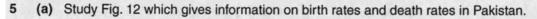
(5c)(ii) This is a very good response with attention being paid to the idea that social, economic and environmental problems increase. The candidate has shown this through points such as: 'increased need for education and medical centres would put a burden on the economy', 'rapid deforestation', and a mismatch between population and resources available. All three marks could be awarded here.

#### Mark awarded = 3 out of 3

**5(d)** This is a very good example of a Level 3 response. There are developed arguments addressing both points of view, and a clear evaluation. For example: 'The population growth is best reduced by increasing literacy for all, is the view I agree with more'. This candidate has also organised the content so that it supports the evaluation, demonstrating that they have thought about their response before writing it. The concluding sentence confirms the evaluation made at the beginning of the response. This response was awarded Level 3, five marks, and would have gained Level 3, six marks, if examples had been used, perhaps of the family planning programmes in Pakistan.

#### Mark awarded = 5 out of 6

## Total marks awarded = 11 out of 25



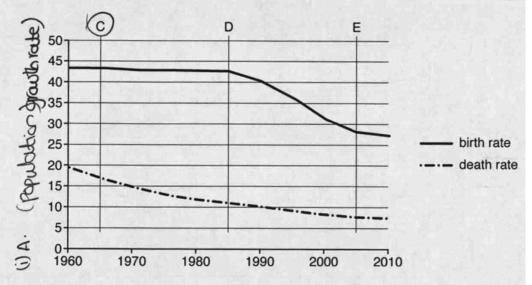


Fig. 12

- (i) On Fig. 12:
  - Add a suitable label for the y-axis (vertical axis).
  - Circle one of the letters C, D, or E on the graph to show the point where natural increase is highest. [2]
- (ii) Give two reasons why Pakistan continues to have a high birth rate.

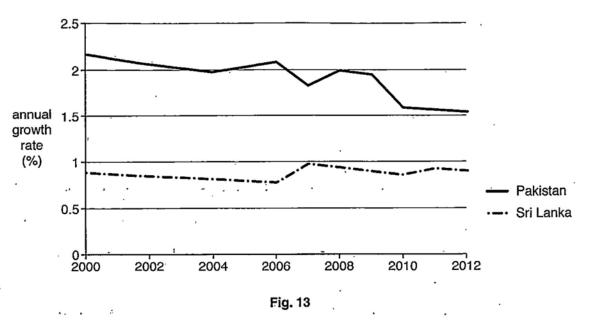
1 There are no family plannings being provided to the people 2 Lack of education in the country leads to high

vate of population. [2]

The death rate in Pakistan has been decreasing every year since 1960. Suggest reasons for this.

It has been decreasing every year since 1960 because better health, sanitation facilities have been provided to the people living in Pakitan. Husing is also provided to the people. Treatment of malnutrition and old homes are made to keep to old people Neve Also here is other continue high birth rate in [3]

(b) Study Fig. 13 which shows changes in population growth rates for two countries between 2000 and 2012.



(i) Compare the main changes in the population growth rate of Pakistan with that of Sri Lanka between these two dates.

Palastan's population has increased than that of Sir lanka since 2000 and 2012. Sri lanka has a annual growth rate lower than 1 but greater than 0.5 and Palaistan had it above 2 in 2000 and than decreased in 2010 and it camedown to almost 1.5. Sri lanka remained constant as Palishyaj decreased abit

	Pakistan has experienced more emigration than immigration.
	A. What is meant by the term 'immigration'?
	When people came in to your country and stay.
	B. Explain what has caused high levels of emigration and the effects of this on the economy of Pakistan.
	High levels at emigration is caused by lack of
	facilities being provided to to people which were living
	in Paloistan, economic instability and lack of Searty
	being provided to the residents, also alot at terrorist
	activities took place in Palisten in the recent years.
	Palistan's economy has gare down as Palistan is
	short of investor since many Pakistari businessmen
	are walking aboad and making maney tore. [5]
(c) (i)	What is meant by the term 'sustainable population growth'?
	It means growing population in a very friendly way
, .	by aboducing new better and efficient things to te [1]
,(ii)	Suggest three problems that might be caused by unsustainable population growth.
1.1.	1 Would lood to less population in to country which
	would result to more enigration.
	2 Would lead to high death rate and less birth
	rule in le country
	3 People would not get attracted to to development
	which has taken place in to country as it usuld not be [3] up to this standards.

(ii) One of the factors affecting population growth is international migration. In recent years.

(d) Read the following two views about reducing the population growth rate in Pakistan.

The population growth rate is best reduced by family planning programmes.

The population growth rate is best reduced by increasing literacy for all, especially females.

Which view do you agree with more? Give reasons and refer to examples you have studied from Pakistan to support your answer.

the first box says that the population growth rate is best reduced by family planning programmes. I think this method of reducing population growth in Pakistan wouldnot actually work since many people living in Pakistan are illebrate or are not very well-educated. So this method is a waste of time for NROs. The second box says that population growth can be reduced by increasing literacy amongst women. I agree with this box more as literacy amongst women would be beneficial for their children and for to family also. This method would efficiently reduce to growth of population in the country as family planning programmes are not very much suitable in Pakistan. So I agree with to second statement more. [6]

[Total: 25]

#### Examiner comment - low

(5a)(i) This candidate was unable to correctly label the y-axis, with 'per 1000 population (per year)' or 'average births and deaths per 1000 people'. They were also unable to gain the mark for identifying 'D' as the point where the natural increase is the highest.

#### Mark awarded = 0 out of 2

(5a)(ii) The response needed to be more specific to gain the two marks. It is not that 'no' family planning is being provided to people, rather that there is opposition to it. Similarly, lack of education in the country is not enough; the candidate needed to say that some people are not educated/are illiterate and so are unaware of population pressure/family planning programmes, etc.

#### Mark awarded = 0 out of 2

(5a)(iii) Two marks were awarded for the points about better health and sanitation facilities; it is the improvement that's important here. A further mark could have been gained if the candidate had developed their ideas around malnutrition to talk about how malnutrition was being dealt with, e.g. improvements in food production.

#### Mark awarded = 2 out of 3

(5b)(i) The candidate did not need to mention other dates within the overall range of 2000 to 2012, or break the overall range into shorter time periods and could not be credited if they did, because the question is asking about the main changes in population growth between the two dates, 2000 to 2012. Although the candidate is correct in using comparative language (greater than, lower than), the content of the response was not clear. The candidate needed to say 'Pakistan is higher than Sri Lanka throughout' or 'Pakistan has decreased overall, but Sri Lanka stays the same'. Greater accuracy in the reading of the start and finish figures for both countries ('Pakistan 2.2% in 2000 and 1.6% in 2012' rather than 'above 2' and 'almost 1.5' and the mention of 'decreased in 2010', for example) would have seen a mark awarded.

#### Mark awarded = 0 out of 3

(5b)(ii)(A) This was a good explanation of the term 'immigration'.

(5b)(ii)(B) The candidate made a good point about the reasons for high levels of emigration: 'the lack of security provided to residents'. To gain more marks, the candidate needed to be more specific about the 'lack of facilities' and how this caused the high levels of emigration. They could have said that people are attracted by the better health and education available abroad, and gained a mark. Greater expansion on the idea of 'in recent years Pakistan's economy has gone down' could have led the candidate to talk about the lack of jobs in Pakistan and gaining a further mark.

### Mark awarded = 2 out of 5

(5c)(i) The candidate has an idea of what the term means, although the expression of this was limited by the candidate's lack of subject-specific vocabulary. No marks could be awarded here.

#### Mark awarded = 0 out of 1

(5c)(ii) A better understanding of the term 'unsustainable population growth' would have helped the candidate to provide a response that was more directed to the question. No marks could be awarded here.

### Mark awarded = 0 out of 3

### Paper 2 – The environment of Pakistan

### Examiner comment - low, continued

(5d) There is one relevant point in this response (many people living in Pakistan are illiterate), which addresses the first point of view, but the point isn't developed. The candidate needs to tell us why illiteracy makes it difficult for family planning programmes to work, e.g. 'many people living in Pakistan are illiterate, so do not understand the flyers/leaflets given out by family planning programmes'. The candidate says about the other point of view 'literacy amongst women would be beneficial for their children and for the family also'. As the point made is not directed to the question, it cannot be awarded a mark. The response is awarded a Level 1, one mark.

Mark awarded = 1 out of 6

Total marks awarded = 5 out of 25



